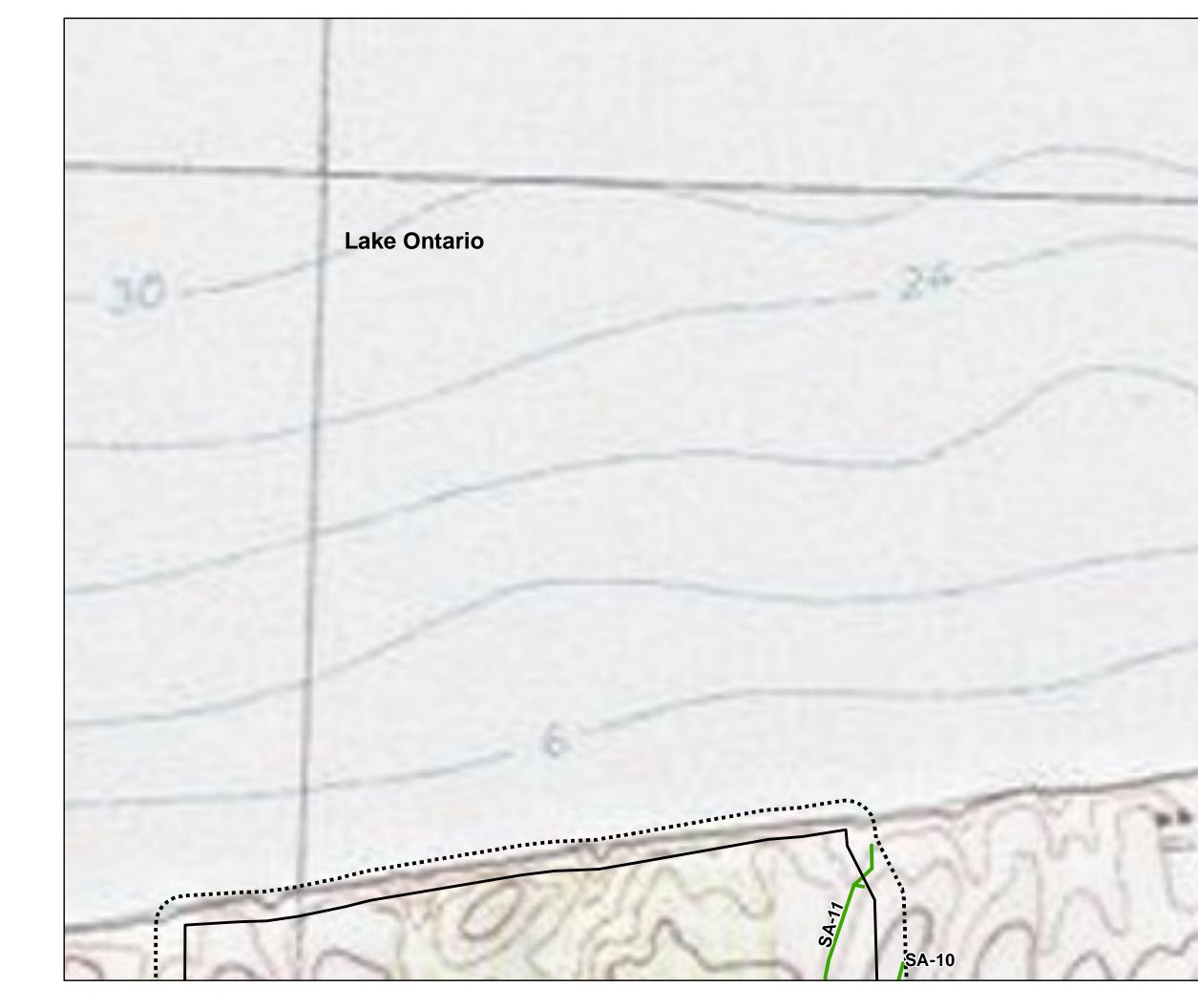




C:\Users\drew.timmis\Desktop\GIS Shapefiles\Somerset\94c Figures\Figure 13-2 Overview.mxd





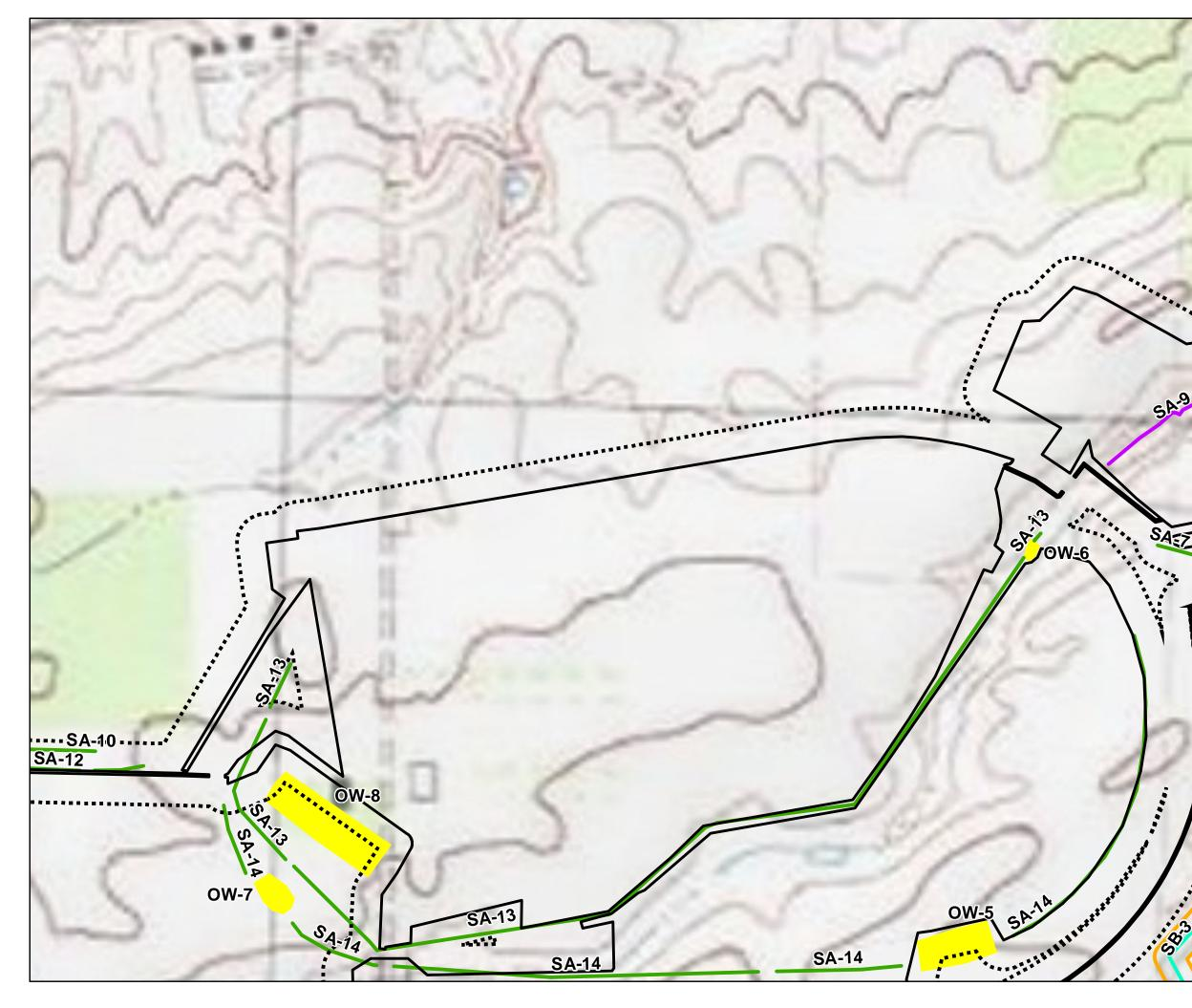
C:\Users\drew.timmis\Desktop\GIS Shapefiles\Somerset\94c Figures\Figure 13-2.mxd



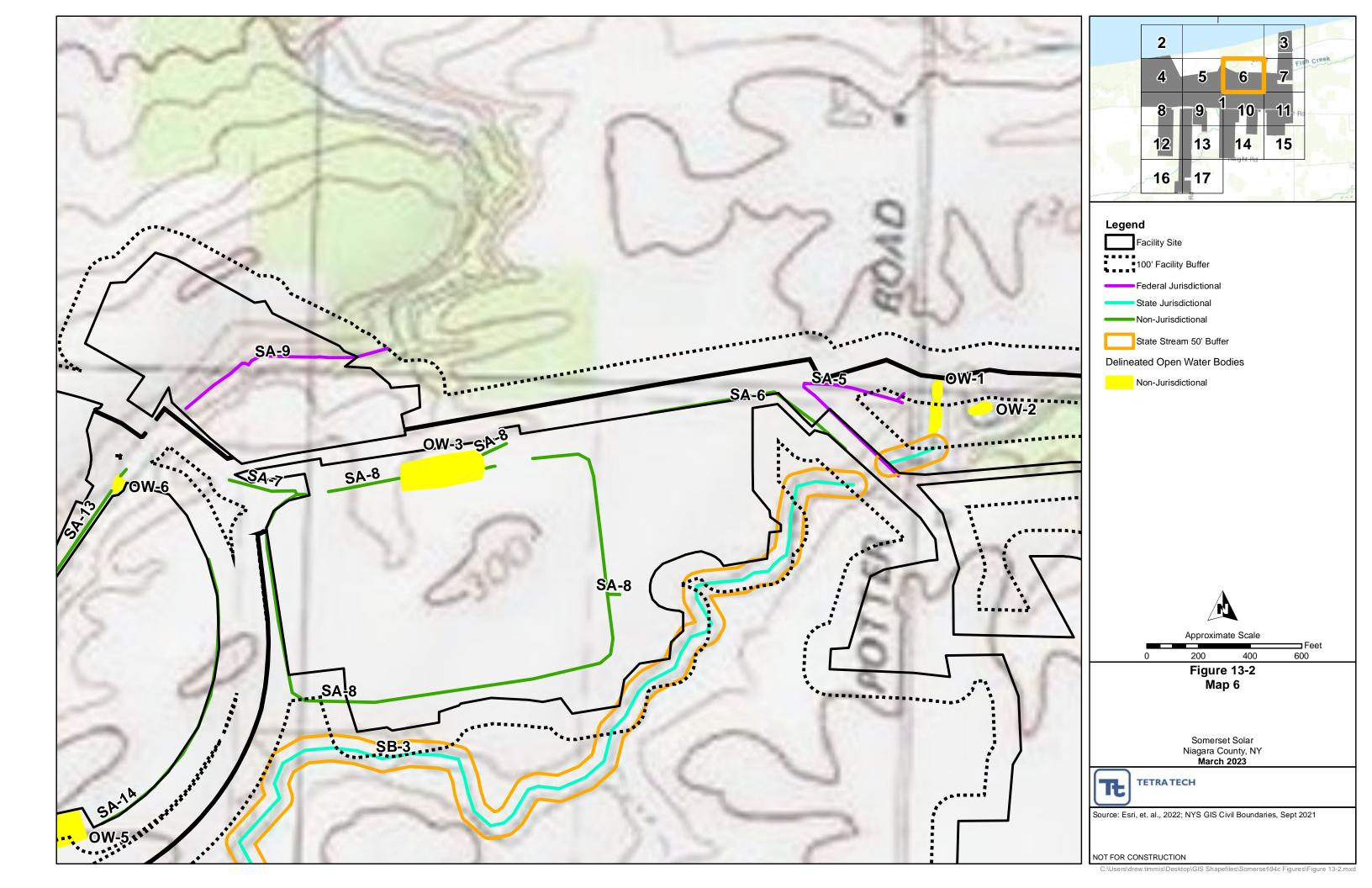


C:\Users\drew.timmis\Desktop\GIS Shapefiles\Somerset\94c Figures\Figure 13-2.mxd




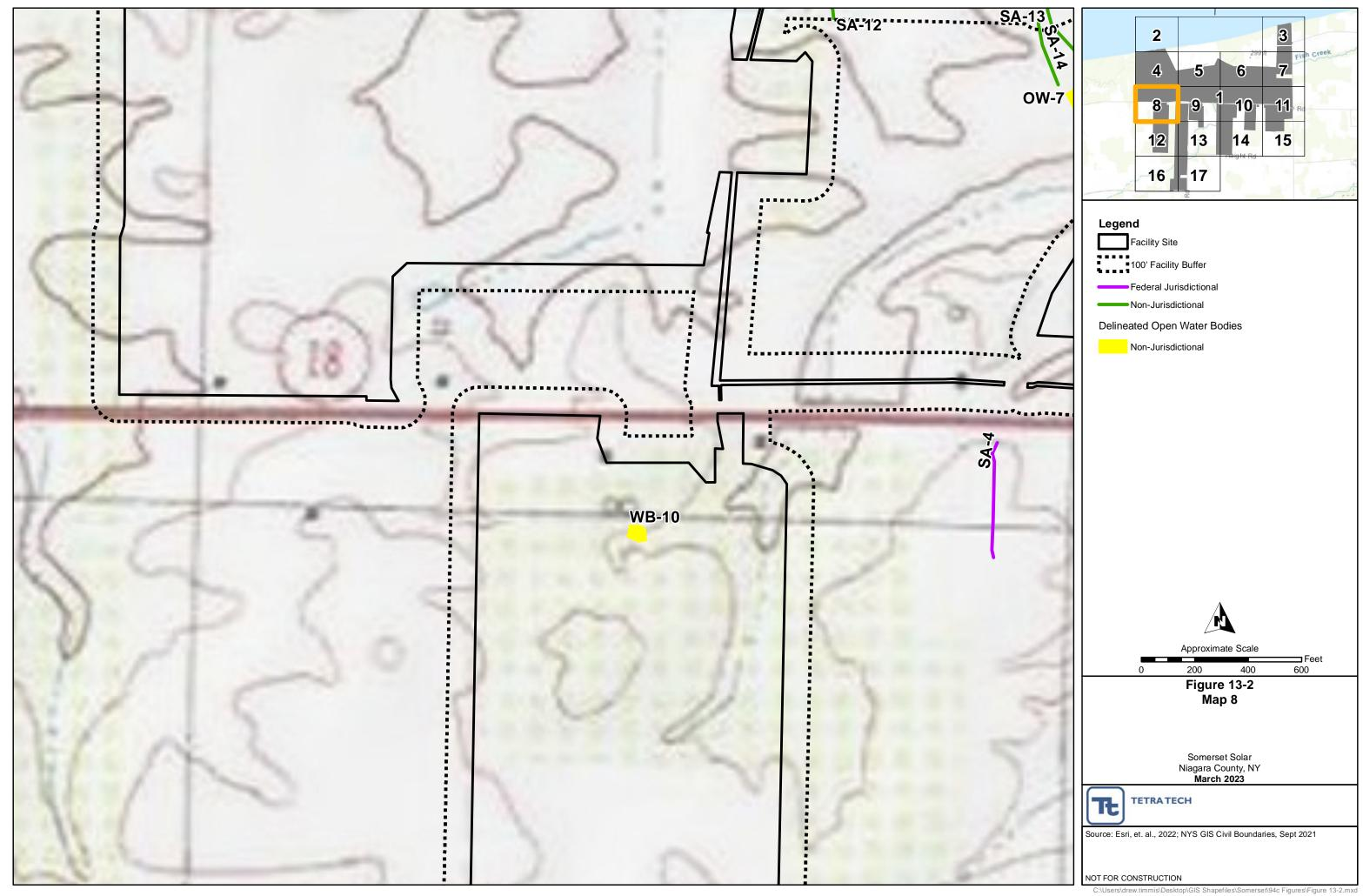


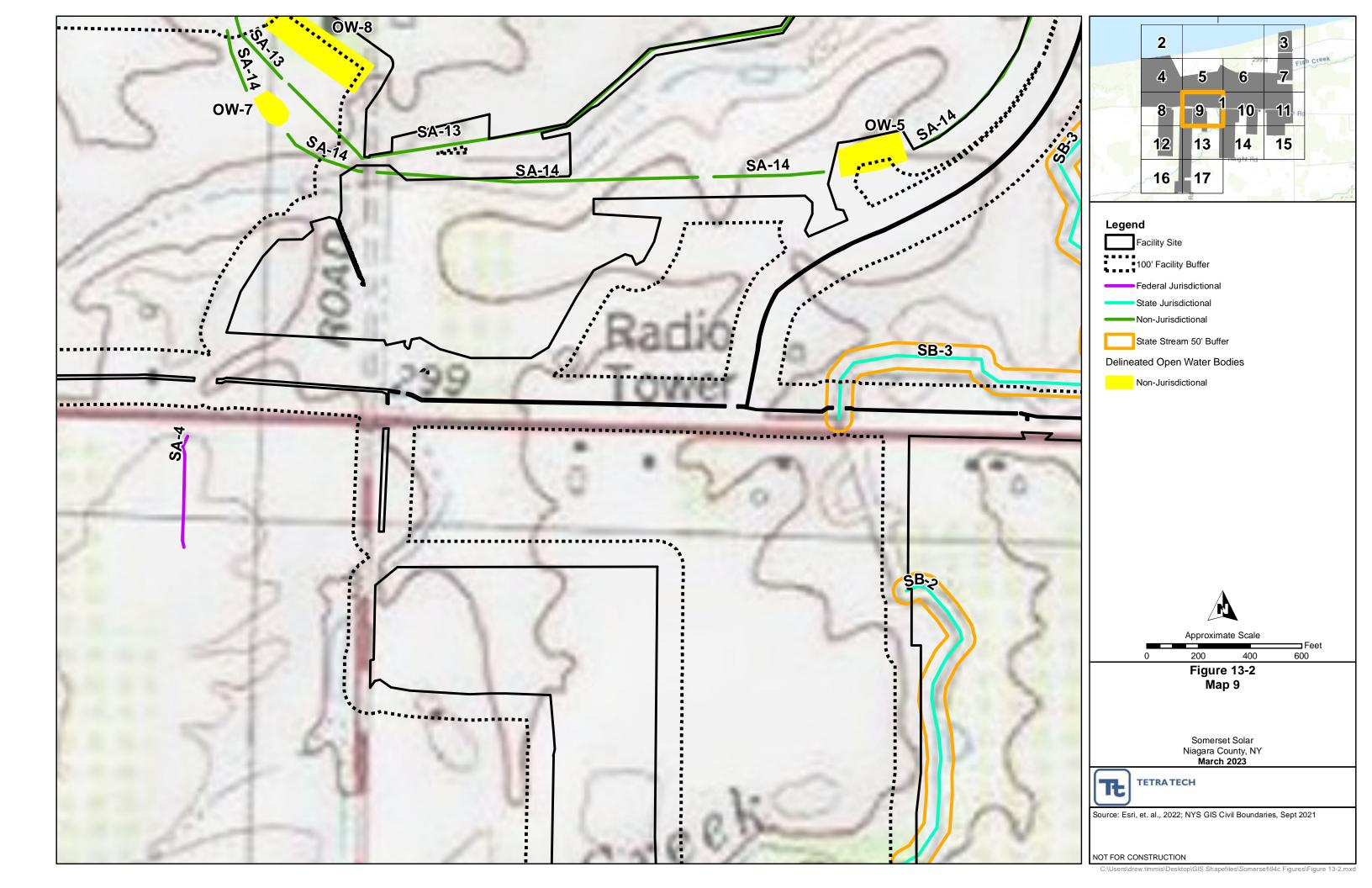


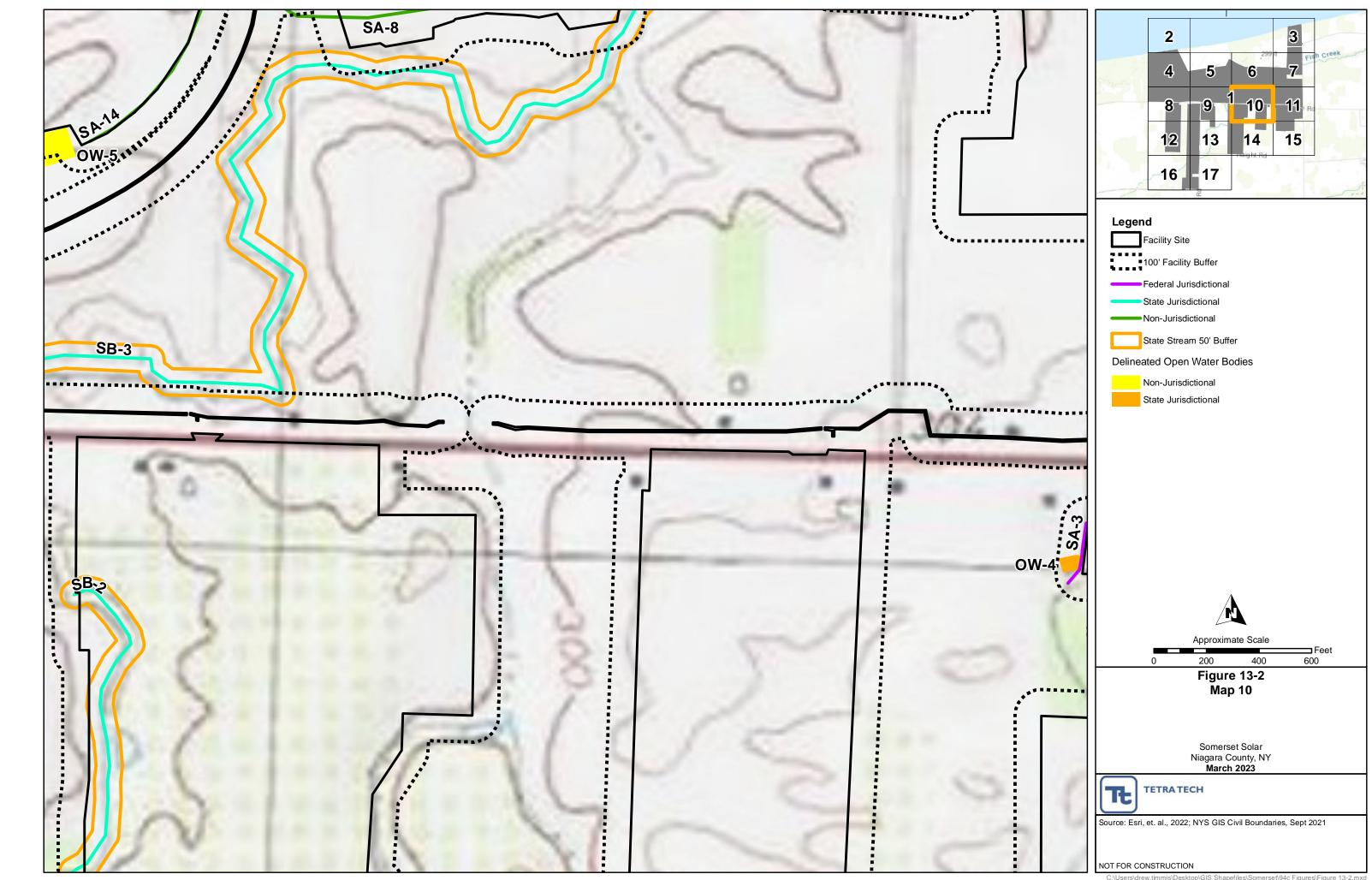




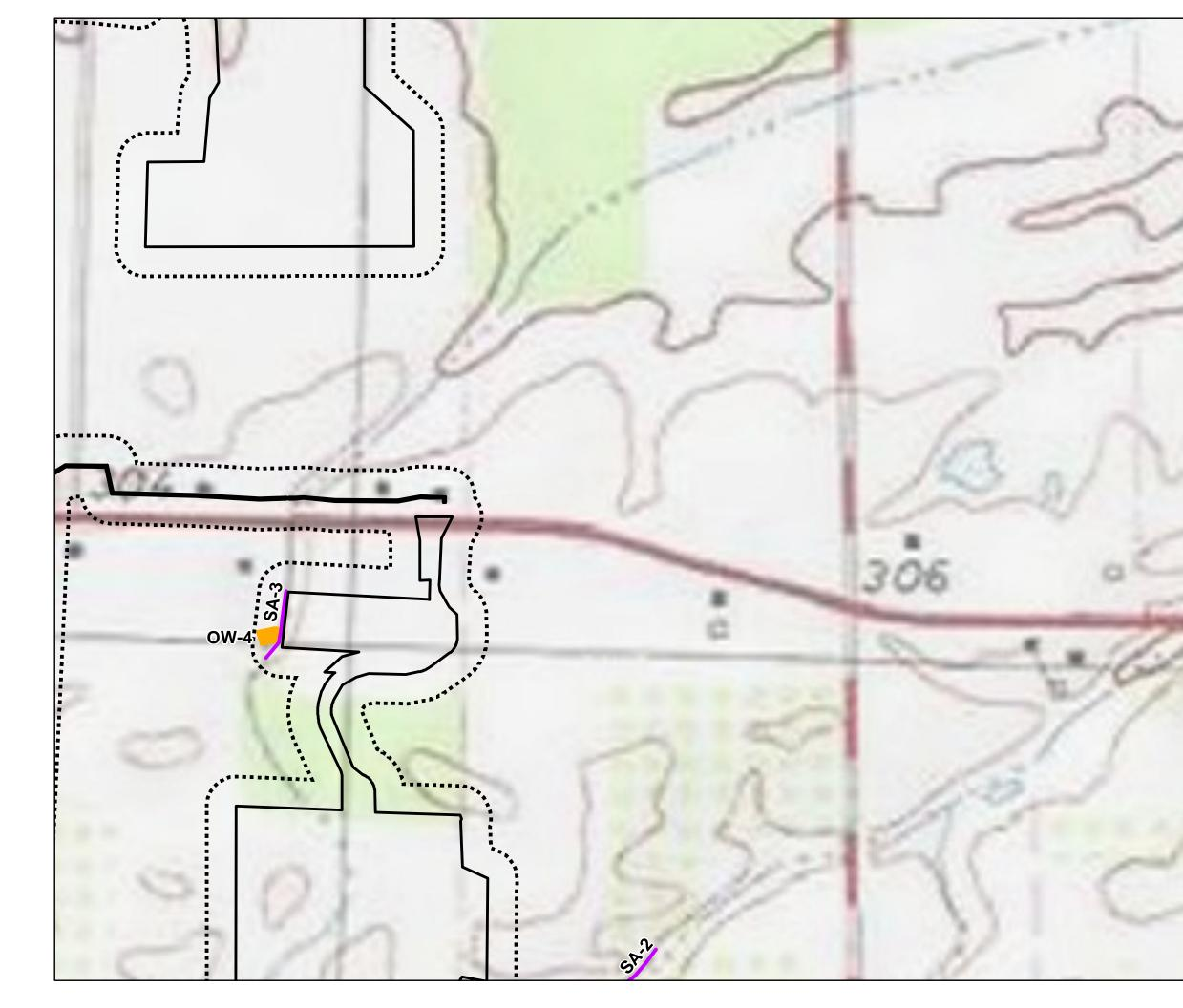


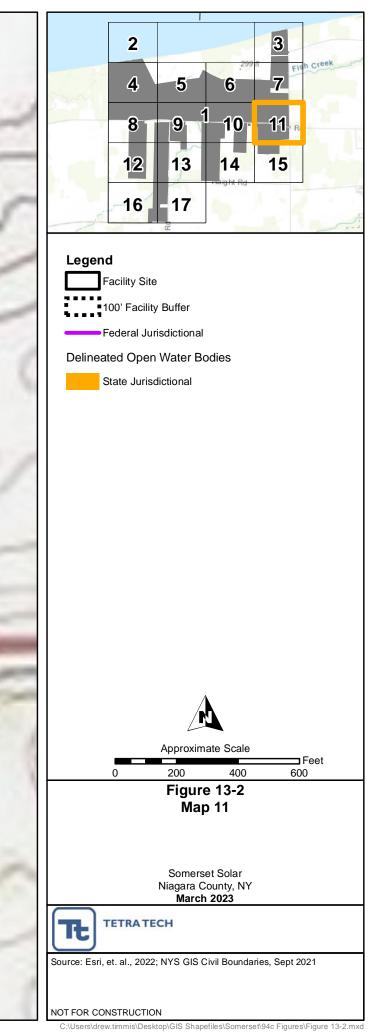







C:\Users\drew.timmis\Desktop\GIS Shapefiles\Somerset\94c Figures\Figure 13-2.mxd

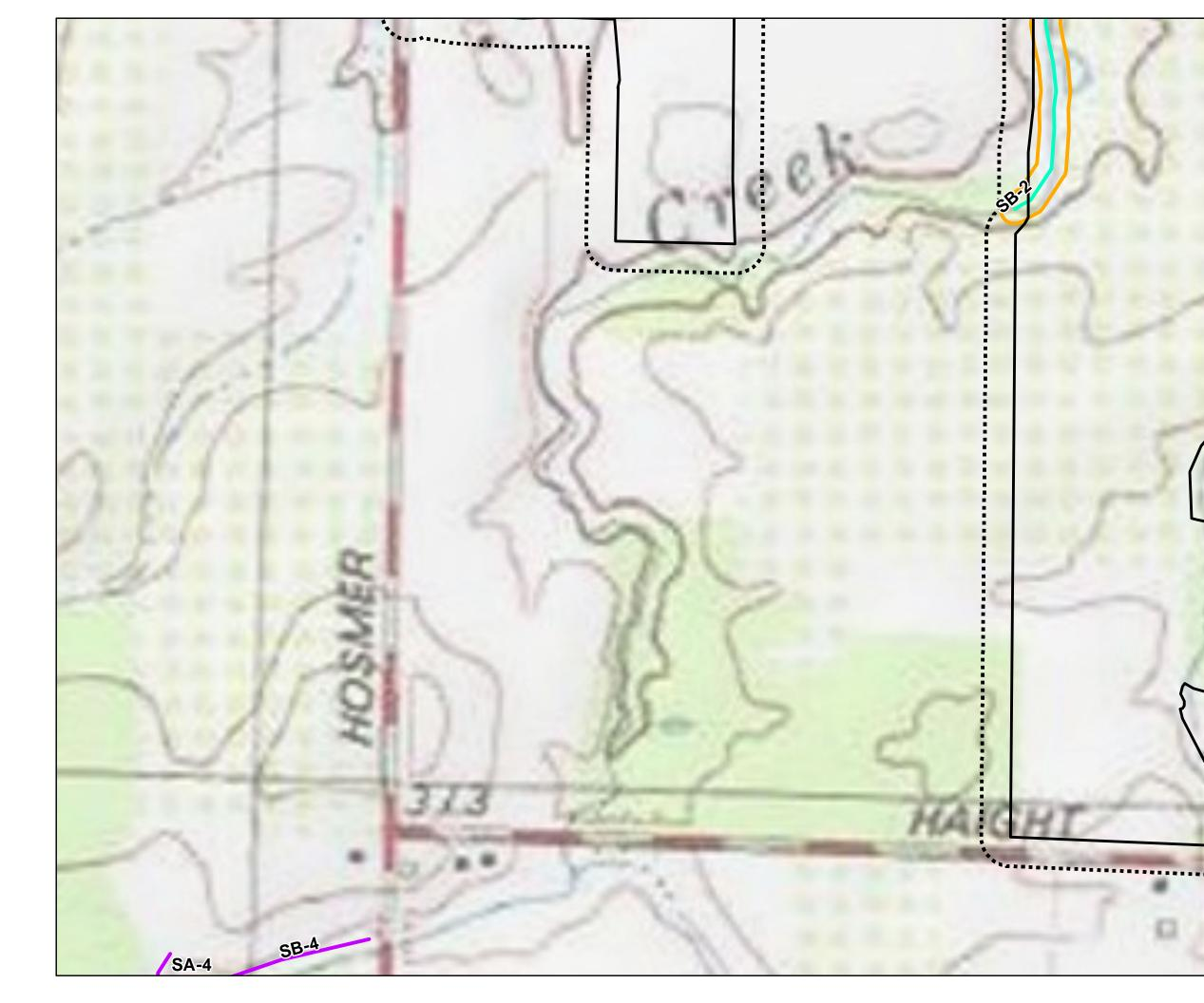


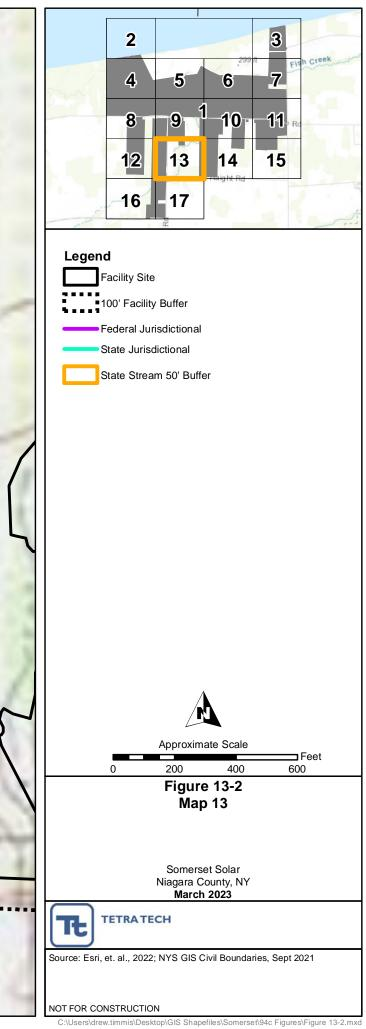


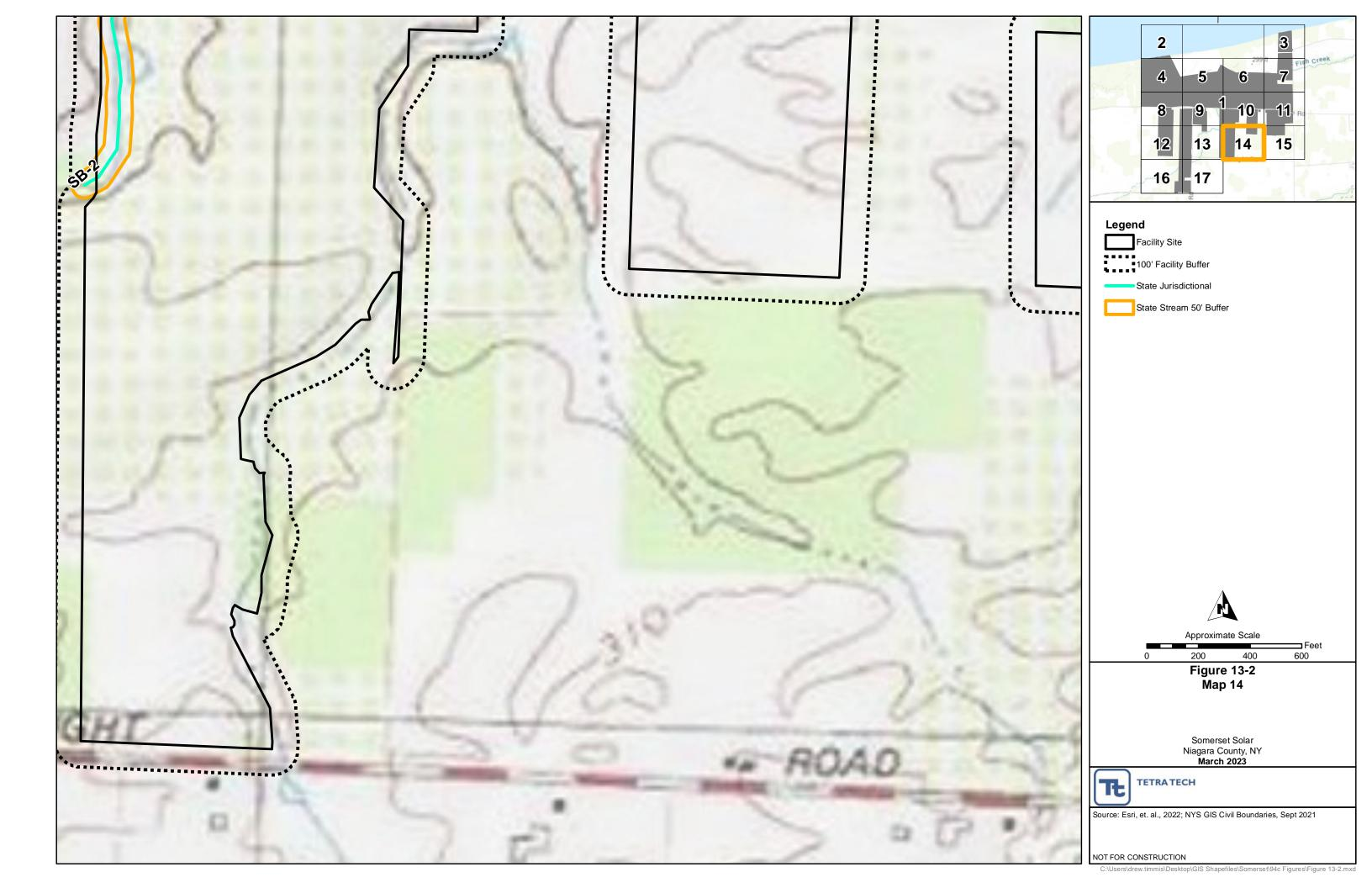


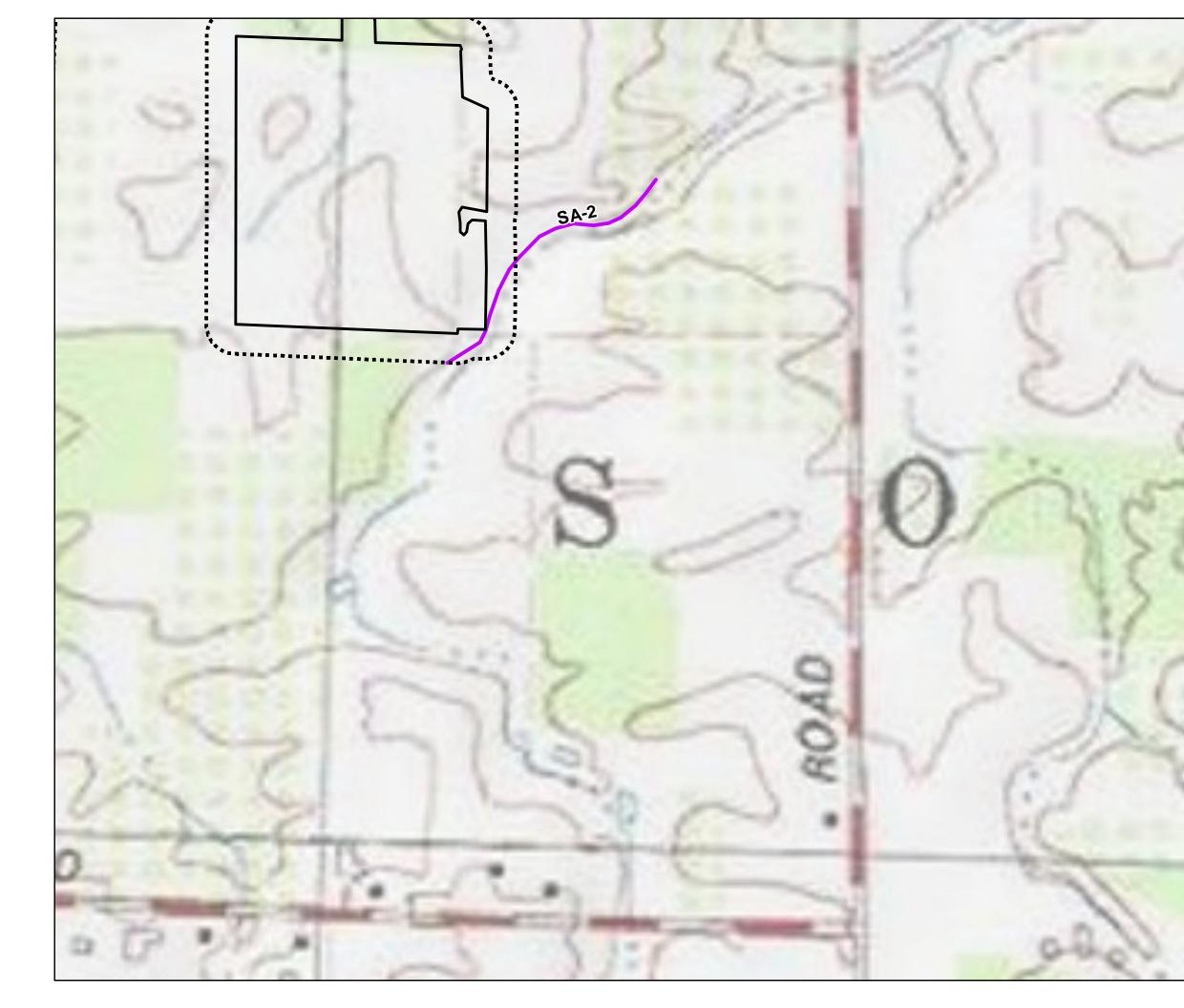



C:\Users\drew.timmis\Desktop\GIS Shapefiles\Somerset\94c Figures\Figure 13-2.mxd











C:\Users\drew.timmis\Desktop\GIS Shapefiles\Somerset\94c Figures\Figure 13-2.mxd

