Appendix 9-2

**OPRHP Facility-Related Correspondence** 



June 24, 2020

Daniel Mackay, Deputy Commissioner/Deputy SHPO New York State Office of Parks, Recreation and Historic Preservation Historic Preservation Field Services Bureau Peebles Island Resource Center, PO Box 189 Waterford, NY 12188-0189

#### RE: Request for Consultation: Riverside Solar, LLC – Riverside Solar Project

Dear Mr. Mackay,

Riverside Solar, LLC (the Applicant) proposes to construct the Riverside Solar Project (Project) under Article 10 of the Public Service Law (PSL) or under Section 94-c of the New York Executive Law. The Project will have a generating capacity of approximately 100 megawatts (MW) of power located on land in the Towns of Lyme and Brownville, Jefferson County, New York (**Figure 1**) (Project Area).

The Project may consist of tracking technology PV panels installed on low-profile racking systems mounted on poles driven directly into the ground. Inverters, which collect the electricity by the panels and convert it from direct current to alternating current, are spaced throughout the Project. The substation will take the power from the inverters and step it up to match the voltage of the electrical grid. A protective fence will surround the Project. Temporary laydown and staging areas will be used during construction to store and position vehicles and equipment. The final solar array specification, as well as locations of arrays, will be finalized as part of micro-siting efforts. Riverside Solar will interconnect to the power grid via a line tap to the existing Lyme to Lyme Tap 115-kV line.

TRC Companies (TRC) has been retained by the Applicant to provide environmental review and licensing services in support of the Project. The purpose of this letter is to initiate formal consultation with the New York State Office of Parks, Recreation, and Historic Preservation (OPRHP) in determining potential impacts to cultural resources that could result from the Project. TRC will also be undertaking cultural resource studies/surveys (Archaeology and Historic Architecture), as required, in support of Project review. To that end, TRC plans to conduct Phase IA and IB archaeological studies (as determined in consultation with your office) and a historic architectural survey in advance of proposed construction to identify potential impacts to cultural resources.

#### Archaeology

The objective of the Phase IA study will be to identify the archaeological sensitivity of the Project Area through review of known archaeological data, archival data, site file information, and previous cultural surveys. The goal of this review will be to identify where archaeological field testing (Phase IB survey) may be needed to identify archaeological resources within the Area of Potential Effect (APE). For archaeological resources, the APE is defined as a location where significant ground disturbance may occur, including the construction of access roads, work spaces, buried electric collection lines, and electrical interconnection facilities. It is anticipated that the installation of posts for solar panels, as well



as fencing, will be conducted by pile-driver or similar device and not constitute a significant ground disturbance.

The Project Area is split into two discrete areas, identified as the Western and Eastern Project Areas. For the Western Project Area, based on a review of the Cultural Resource Information System (CRIS), a portion of the Project Area is identified as archaeologically sensitive. Four previously recorded archaeological sites are located within a one-mile radius of the Western Project Area, none of which have been recorded within the Project Area (**Figure 2; Table 1**). Four New York State Museum (NYSM) Areas (Areas 3575, 7414, 3580, and 3494) are located within a one-mile radius of the Western Project Area as are two NYSM Sites (Site 7416 and 3434). None of the NYSM Areas or Sites are located within the Project Area. Two cemeteries are noted on CRIS: Freeman Cemetery and an Unnamed Cemetery. Both are at least 0.2 miles from the Project Area.

Four archaeological surveys have been conducted within a one-mile radius, none of which are within the Western Project Area. Eleven consultation projects have been conducted within a one-mile radius, none of which are within the Project Area.

Site Number	Site Type	NRHP-Eligibility	Distance from Project Area
04513.000116	Historic, unknown	Undetermined	0.61 mi northwest
04513.000117	Historic, unknown	Undetermined	0.61 mi northwest
04548.000062	Historic, industrial	Undetermined	0.77 mi northwest
04548.000073	Historic, unknown	Undetermined	0.72 mi northwest
NSYM 7416	n/a	n/a	0.64 mi north
NYSM 3434	n/a	n/a	0.69 mi northwest

Table 1: Previously Recorded Archaeological Sites within One Mile of Western Project Area

For the Eastern Project Area, based on a review of CRIS, the Project Area is not identified as archaeologically sensitive, though archaeological sensitive areas are noted within a one-mile radius. One previously recorded archaeological site is located within a one-mile radius of the Eastern Project Area: an historic domestic site that was recommended not eligible for inclusion in the National Register of Historic Places (NRHP) (**Figure 3; Table 2**). No NYSM Areas or Sites have been identified within one mile of the Eastern Project Area. No cemeteries are located within a one-mile radius.

Two archaeological surveys have been conducted within a one-mile radius, none of which are within the Eastern Project Area. Five consultation projects have been conducted within a one-mile radius, none of which are within the Project Area.

<b>Table 2: Previously Recorded</b>	Archaeological Sites within	One Mile of Eastern Project Area

Site Number	Site Type	NRHP-Eligibility	Distance from Project Area
04504.000074	Historic, domestic	Not Eligible	0.93 mi southeast



Should a Phase IB survey be recommended by your office, the Applicant will conduct the study in accordance with the *New York Archaeological Council's Standards for Cultural Resource Investigations* and the Curation of Archaeological Collections in New York State (1994), and the State Historic Preservation Office Phase I Archaeological Report Format Requirements (2005).

#### Historic Architecture

The APE for above-ground resources is defined as the geographic area or areas within which the undertaking may directly or indirectly cause changes in the character or use of historic properties. The APE for historic architecture is determined in relation to the scale of the undertaking, including new construction, improvements, or demolitions to be made during operation and maintenance of the Project.

Based on a review of CRIS, there are no previously recorded, above-ground architectural resources within the Project Areas. Results of a CRIS search of a one-mile radius of the Western Project Area identified 55 previously surveyed architectural resources, of which eight (8) are NRHP-listed, 12 are NRHP-eligible, 33 have been determined not eligible for NRHP listing, and two (2) have undetermined eligibility status (**Table 3**). These results include an NRHP-listed building district, the Chaumont Historic District (USN 4548.000116), and the NRHP-listed Cedar Grove Cemetery (USN 04548.000036). Results of a CRIS search of a one-mile radius of the Eastern Project Area identified no previously surveyed architectural resources.

USN	Name	Eligibility Status
04548.000001	LERAY-CLARK HOUSE/EVANS-GAIGE/DILLENBACK - 27655 EVANS ST	Listed
04548.000003	CHAUMONT HOUSE - 11616 MAIN ST	Listed
04548.000037	GEORGE HOUSE - 27405 WASHINGTON ST	Listed
04548.000038	GEORGE BROTHERS BUILDING - 27428 Mill St	Listed
04548.000116	Chaumont Historic District	Listed
04548.000036	Cedar Grove Cemetery	Listed
04548.000024	Chaumont Railroad Station	Listed
04548.000039	Chaumont Grange Hall & Dairymen's League Building	Listed
04513.000122	27707 Water St	Eligible
04513.000123	27605 Water St	Eligible
04513.000124	27587 Water St	Eligible
04513.000125	27375 Washington St	Eligible
04513.000126	27487 Washington St	Eligible
04513.000127	27490 Washington St	Eligible
04548.000034	St. Paul's ME Church - 27487 WASHINGTON ST	Eligible
04548.000069	1-1/2 story gabled ell plan - 27605 Water St	Eligible
04548.000070	1-1/2 story gable front residence - 27587 Water St	Eligible
04548.000071	2-story gable-front w/1-story porch - 27375 Washington St	Eligible
04548.000072	1-1/2 story, gable front, side-hall residence - 27490 Washington St	Eligible
04548.000100	11792 NY 12E	Eligible

#### Table 3: Previously Recorded Architectural Resources within One Mile of Western Project Area



USN	Name	Eligibility Status
04504.000046	16518 WITT RD	Not Eligible
04504.000057	26842 SMITH RD	Not Eligible
04504.000079	Hilts - 16429 Witt Rd 13622	Not Eligible
04548.000029	PLUNDER HOUSE (Demolished 2007) - 12221 MAIN ST (NY 12)	Not Eligible
04548.000063	Lyme Free Library - 12165 Main St.	Not Eligible
04548.000064	residence - 12418 NY 12E	Not Eligible
04548.000082	BIN 1010120 - NY 12E	Not Eligible
04548.000089	11677 NY 12E	Not Eligible
04548.000090	11696 NY 12E	Not Eligible
04548.000091	11702 NY 12E	Not Eligible
04548.000092	11736 NY 12E	Not Eligible
04548.000093	11742 NY 12E	Not Eligible
04548.000094	11757 NY 12E	Not Eligible
04548.000095	11760 NY 12E	Not Eligible
04548.000096	11764 NY 12E	Not Eligible
04548.000097	11768 NY 12E	Not Eligible
04548.000098	11771 NY 12E	Not Eligible
04548.000099	11787 NY 12E	Not Eligible
04548.000101	11793 NY 12E	Not Eligible
04548.000102	11802-06 NY 12E	Not Eligible
04548.000103	11828 NY 12E	Not Eligible
04548.000104	27651 Water St	Not Eligible
04548.000105	27663-65 Water St	Not Eligible
04548.000106	27669 Water St	Not Eligible
04548.000107	27670 Water St	Not Eligible
04548.000108	27675 Water St	Not Eligible
04548.000109	27683 Water St	Not Eligible
04548.000110	27691 Water St	Not Eligible
04548.000111	27702 Water St	Not Eligible
04548.000112	27638 Evans St	Not Eligible
04548.000113	27660 Evans St	Not Eligible
04548.000114	27561 Church St	Not Eligible
04548.000115	US Post office, modern - 12061 NY 12E	Not Eligible
04548.000074	Main School Building, old but altered - 11868 Academy St	Undetermined
04548.000117	MeKeel - 8066 county route 125 13622	Undetermined

The Western Project Area is located adjacent to and partially within the Village of Chaumont. The Eastern Project Area is located approximately seven miles east of the Village of Chaumont near Perch Lake. The Western Project Area contains primarily cleared parcels, with smaller wooded areas, tilled agricultural fields, and small streams. Review of contemporary aerial photography reveals two potential architectural resources within the Western Project Area, both farms on Case Road. The Eastern Project Area contains primarily cleared



parcels, with smaller wooded areas and tilled agricultural fields. Review of contemporary aerial photography reveals one house within the Eastern Project Area. These resources have not previously been surveyed. Project design is not finalized and physical impacts to above-ground resources in the Project Area are unknown.

The APE for direct and indirect effects includes the Project Area and those areas farther removed in distance where Project components will be visible and where there is a potential for a significant visual effect. Per the procedures set forth in 16 NYCRR § 1000.2 (ar), the Study Area to be used for above-ground resource analysis should generally include areas within a radius of at least five miles of the Project Area boundaries.

Based on previous surveys of large solar energy projects that used a two-mile Study Area approved by OPRHP, a two-mile radius Study Area may also be appropriate for this Project. The APE may be refined further to include areas that fall within the potential Project Area viewshed (i.e., those areas from which the Project is potentially visible) within the defined Study Area. The final Study Area and APE will be determined in consultation with your office. A five-mile radius of the Project Area includes parts of the Towns of Lyme, Brownville, Hounsfield, Clayton, and Orleans; and the Villages of Chaumont (in Lyme) and Dexter (in Brownville). A two-mile Study Area would include the same localities, except for the Town of Hounsfield and the Village of Dexter.

#### **Recommendations**

#### Archaeology

The Project Area is characterized as undisturbed and has not been subject to previous archaeological study. Should your office determine that a Phase IB survey is warranted, TRC assumes that as with similar projects, the survey would be limited to areas of significant ground disturbance.

#### Historic Architecture

There are three potential architectural resources within the Project Areas, of indeterminate construction dates and which have not been previously surveyed. Several unassessed resources are also present in the vicinity of the Project Area. TRC looks forward to your review of this information to determine the need for further study of potential Project effects.

We look forward to continued consultation with your office as well as submittal of detailed cultural resource work plans, as needed, in support of the licensing process. Should you have any questions or require additional information, please do not hesitate to contact me at (301) 276-8040, or tsara@trccompanies.com.

Sincerely yours,

Timothy R. Sara, RPA Program Manager, Cultural Resources

cc: Rachel Silva, TRC Brett Hastings, Geronimo Energy

file 373222.0000.0000



#### Attachments

Figure 1: General Project Location in Jefferson County, New York.

- Figure 2: Western Project Area Superimposed OPRHP CRIS Webviewer Results for Archaeologically Sensitive Areas (accessed April 2020).
- Figure 3: Eastern Project Area Superimposed OPRHP CRIS Webviewer Results for Archaeologically Sensitive Areas (accessed April 2020).



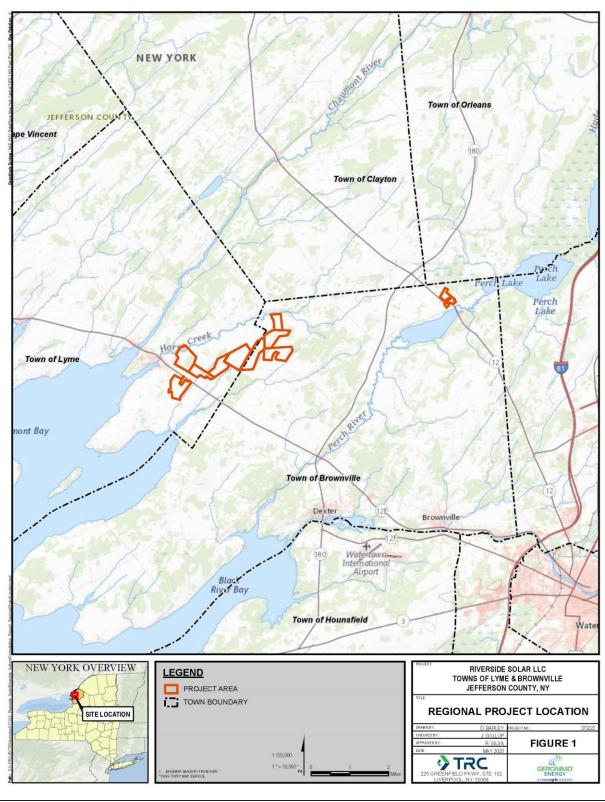


Figure 1: General Project Location in Jefferson County, New York.



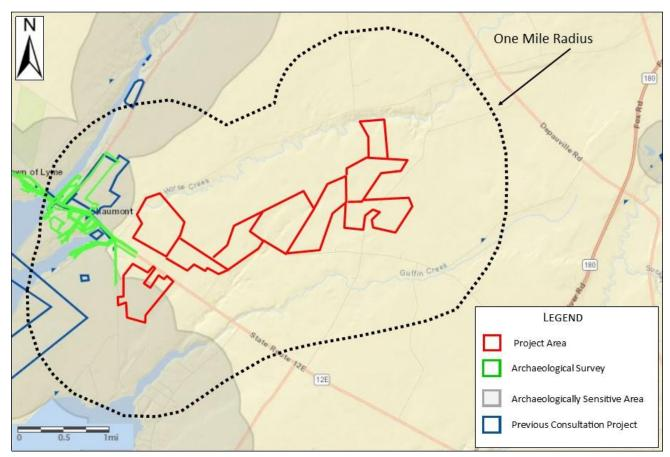


Figure 2: Western Project Area Superimposed OPRHP CRIS Webviewer Results for Archaeologically Sensitive Areas and NRHP-Eligible within a One-Mile Radius (*accessed April 2020*).



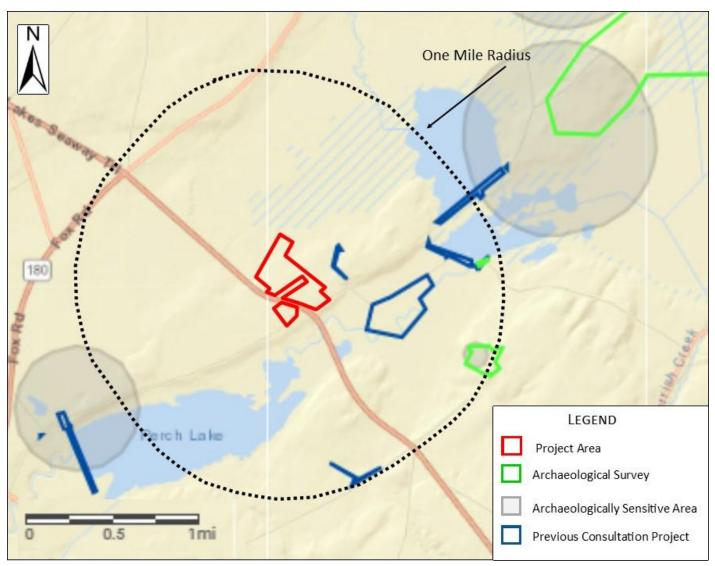


Figure 3: Eastern Project Area Superimposed OPRHP CRIS Webviewer Results for Archaeologically Sensitive Areas and NRHP-Eligible within a One-Mile Radius (*accessed April 2020*).



Parks, Recreation and Historic Preservation

ANDREW M. CUOMO Governor ERIK KULLESEID Commissioner

### ARCHAEOLOGY COMMENTS

Phase IA/IB Archaeological Survey Recommendation for 300+ Acre Solar Facilities Project: Riverside Solar PR#: 20PR03909 Date: 7/1/2020

The State Historic Preservation Office/Office of Parks, Recreation and Historic Preservation (SHPO/OPRHP) recommends a Phase IA archaeological survey, including recommendations for potential Phase IB archaeological field testing. A Phase IA: Literature Search and Sensitivity Study is the initial assessment of the overall sensitivity of a project area (*Area of Potential Effects or APE*) for the presence of archaeological sites and Native American sites of religious and cultural significance and to guide any subsequent field investigations. The Phase IA should be conducted early in project planning to allow the results to be used in developing project options. Research should be comprehensive, using the SHPO/OPRHP's site files and archeological library, as well as other sources such as universities, local libraries, museums, Indian Nations, historical societies, local informants or other pertinent sources. An initial field inspection of the project area must be conducted to assess the level of testing that may be necessary. This study should document the cultural history of the project area, relevant environmental and geological data, the boundaries and description of the proposed project, any previous ground disturbance, known archaeological sites and provide Phase IB field investigation recommendations.

To protect the archaeological record and to refine the Phase IB archaeological testing scope-of-work, the SHPO/OPRHP strongly encourages developers to reduce grubbing and grading activities, reduce the width of trenches to 3 feet or less, and reduce or eliminate grading for the construction of roadways and staging areas.

#### Recommendations for the Development of the Phase IB Archeological Scope of Work

Phase IB archaeological testing is not recommended for panel arrays; perimeter fencing and utility poles, if their associated posts are driven or drilled into the ground and no grubbing or grading is involved, and for excavations and grading less than six inches in depth. Phase IB testing is also not recommended for trenches less than three feet wide. However, if the installation of the panel array supports, fencing or utility poles requires grubbing and grading exceeding six inches in depth, then Phase IB archaeological testing is recommended.

Phase IB archaeological testing is recommended for areas of substantial proposed ground disturbance, which includes areas of grading and excavation more than six inches deep, grubbing, tree and stump removal, and trenches more than three feet wide, unless the archaeological sensitivity warrants greater effort.

Our office does not conduct archaeological surveys. A 36 CFR 61 qualified archaeologist should be retained to conduct the Phase IA/IB survey.

If you have any questions concerning archaeology, please contact Tim Lloyd at Timothy.Lloyd@parks.ny.gov.



Parks, Recreation, and Historic Preservation

ANDREW M. CUOMO Governor ERIK KULLESEID Commissioner

October 08, 2020

Andrew Davis NYS DPS Three Empire State Plaza Albany, NY 12223

Re: PSC Riverside Solar/ 100 MW/ 1,067 Acres Brownville, Chaumont, and Lyme, Jefferson County, NY 20PR03909

Dear Andrew Davis:

Thank you for requesting the comments of the Division for Historic Preservation of the Office of Parks, Recreation and Historic Preservation (OPRHP). We have reviewed the submitted materials in accordance with the New York State Historic Preservation Act of 1980 (Section 14.09 of the New York Parks, Recreation and Historic Preservation Law). These comments are those of the Division for Historic Preservation and relate only to Historic/Cultural resources.

We have reviewed the Phase IA archaeological survey report (NO. 20SR00447). The Archaeology Unit of the OPRHP has recently developed an archaeological sensitivity model and Phase IB testing protocol (see attachment). OPRHP recommends that the attached model and testing protocol be adopted for the Phase IB archaeological survey for this project.

If further correspondence is required regarding this project, please refer to the OPRHP Project Review (PR) number noted above. If you have any questions, please contact me via email.

Sincerely,

92

Tim Lloyd, Ph.D., RPA Scientist - Archaeology timothy.lloyd@parks.ny.gov

via e-mail only



Parks, Recreation and Historic Preservation

ANDREW M. CUOMO Governor ERIK KULLESEID Commissioner

### ARCHAEOLOGY COMMENTS

SOLAR FACILITY Phase IA/IB Archaeological Survey Recommendations/Sensitivity Model

Project: Riverside Solar PR#: 20PR03909 Date: 10/8/2020

The State Historic Preservation Office/Office of Parks, Recreation and Historic Preservation (SHPO/OPRHP) recommends a Phase IA archaeological survey, including Phase IB testing recommendations. A Phase IA: Literature Search and Sensitivity Study is the initial assessment of the overall sensitivity of a project area (*Area of Potential Effects or APE*) for the presence of archaeological sites and Native American sites of religious and cultural significance and functions to guide subsequent field investigations.

The State Historic Preservation Office/Office of Parks, Recreation and Historic Preservation (SHPO/OPRHP) recommends that Phase IB archaeological testing is warranted for areas of substantial proposed ground disturbance that fall within areas of high archaeological sensitivity. Substantial proposed ground disturbance includes: (1) grading and excavation more than six inches deep; (2) grubbing, tree and stump removal; and (3) trenches more than three feet wide. Phase IB archaeological testing is not recommended for panel arrays; perimeter fencing and utility poles, if their associated posts are driven or drilled into the ground and no grubbing or grading is involved, and for excavations and grading less than six inches in depth.

The SHPO defines areas of high sensitivity, where archaeological sites are most likely to be identified, as those: (1) within 100-meters (328 feet) of permanent water (rivers, streams, wetlands, ponds and lakes and hydric soils) and on slopes equal to or less than 12%; (2) within known archaeological sites; and (3) locations of standing or demolished historic structures. Hydric soils are included to account for areas that may not be currently near water but were in the past. The 100-meter cut off from water is based on data presented by Robert E. Funk in his 1993 *Archaeological Investigations in the Upper Susquehanna Valley, New York State.* Testing should conform to the 1994 New York Archaeological Council Standards.

All other portions of the project area are considered to have low sensitivity for the presence of archaeological sites, including areas of previous ground disturbance. The SHPO has no archaeological concerns with low sensitivity areas and does not recommend Phase IB testing in these locations.

If project design flexibility or shovel ready status is desired, the SHPO recommends 100% sampling of all highly sensitive areas irrespective of the nature and type of construction impacts. With this approach, changes in project design will not require further archaeological consultation except for changes that may impact archaeological sites or that increase the size of the project area.

Our office does not conduct archaeological surveys. A 36 CFR 61 qualified archaeologist should be retained to conduct this work.

Please provide the interested Indian Nations with a copy of the Phase IA report, including the Phase IB archaeological testing scope-of-work and request that the Indian Nations provide cultural resource comments

to the Secretary of the Public Service Commission (address enclosed) and copy the SHPO/OPRHP. Indian Nation contact information is enclosed.

If you have any questions concerning archaeology, please contact Tim Lloyd at <u>Timothy.Lloyd@parks.ny.gov</u>.

#### Hon. Michelle L. Phillips

Secretary to the Commission New York State Public Service Commission Agency Building 3 Albany, NY 12223-1350 Phone: (518) 474-2500 Fax: (518) 474-9842 E-mail: <u>secretary@dps.ny.gov</u>

#### Indian Nation Contact Information

#### **Onondaga Nation**

Anthony Gonyea, Faithkeeper 4040 State Route 11 Onondaga Nation Administration Building Via: Nedrow, New York 13120 Cell: (315) 952-3109 Email: tony61gonyea@gmail.com Email: stevethomas808@yahoo.com



November 4, 2020

Daniel Bagrow Historic Preservation Program Analyst Division for Historic Preservation New York State Office of Parks, Recreation and Historic Preservation Peebles Island State Park P.O. Box 189, Waterford, New York, 12188-0189

#### RE: Submittal of Historic Architecture Survey Methodology: Proposed Riverside Solar Project, Towns of Lyme and Brownville, Jefferson County, New York (20PR03909)

Dear Mr. Bagrow,

Riverside Solar, LLC, (Riverside Solar), a subsidiary of National Grid Renewables, LLC, (f/k/a Geronimo Energy, LLC), is proposing to construct a solar energy facility (Riverside Solar Project or Project) licensed by the Office of Renewable Energy Siting under Section 94-c of the New York State Executive Law. The Project will have a generating capability of approximately 100 megawatts (MW) of power. Your office, in its review comments received on September 16 and 28, 2020, through the Cultural Resources Information System (CRIS), requested a Historic Architecture Survey be conducted for the Project via the Trekker mobile application, following the July 30, 2020, *New York State Historic Preservation Office Guidelines for Solar Facility Development Cultural Resources Survey Work* [OPRHP Guidelines].

#### **Project Setting**

The Riverside Solar Project Area is located in the Towns of Lyme and Brownville, adjacent to the Village of Chaumont. The Project Area consists of agricultural fields and wooded areas.

#### **Project Description**

The Project may consist of tracking technology PV panels installed on low-profile racking systems mounted on poles driven directly into the ground. Inverters are spaced throughout the Project. The substation will take the power from the inverters and step it up to match the voltage of the electrical grid. A protective fence will surround the Project. Temporary laydown and staging areas will be used during construction to store and position vehicles and equipment. The final solar array specification, as well as locations of arrays, will be finalized as part of micro-siting efforts. Riverside Solar will interconnect to the power grid via a line tap to the existing Lyme to Lyme Tap 115-kV line.

The Project as currently proposed will include a total of 1,067 acres of land. The acreage that will be directly impacted by Project components is unknown at this time. The final solar array specification, as well as locations of arrays, will be finalized as part of micro-siting efforts.

#### Survey Methodology

As per the September 16 and 28, 2020, OPRHP Project review requests, and consistent with the OPRHP Guidelines for solar arrays covering 100 acres or more, TRC, on behalf of Riverside Solar, proposes the following survey methodology to complete the requested historic architectural survey and visual effects assessment. TRC completed a GIS analysis identifying all areas within a two-mile radius that will have positive visibility of the solar field based on bare-earth topography only (Figure 1). Vegetation and buildings were not factored into the visibility modeling.

Based on the survey request, TRC will complete a survey of all properties 50 years old or older within the Zone of Visual Impact (ZVI), which is defined as areas within the two-mile radius of the solar field that the bare earth topography visibility modeling shows will have positive visibility of the Project.

TRC will identify and map all previously identified National Register of Historic Places (NRHP) listed and eligible architectural resources and architectural resources with an undetermined eligibility status in CRIS, within the ZVI, as defined above. TRC will complete a reconnaissance-level, historic architectural survey to identify, document, and evaluate for NRHP eligibility, architectural resources 50 years old or older within the ZVI. The survey will include updates to all previously identified resources from the following categories: resources with undetermined NRHP status in CRIS, NRHP-eligible resources, and NRHP-listed resources. TRC will pay close attention to newly identified resources and resources with an undetermined NRHP status that are found in concentrations or clusters that may form a historic district. TRC will photograph and update the NRHP status of previously surveyed resources.

Additionally, TRC's Architectural Historians, who exceed the professional qualification standards set forth by the *Secretary of the Interior* for both Architectural Historians and Historians (36 CFR § 61), will survey new resources that, in their opinion, may meet NRHP eligibility criteria. All resources will be assessed from public rights of way. TRC will not survey resources that meet the NRHP age criterion but do not possess sufficient historic architectural integrity or historical merit to be recommended NRHP-eligible under any criterion. TRC will utilize the Trekker mobile application for completion of the survey.

#### Reporting

TRC will submit an Historic Resources Survey Report that will include survey results and an assessment of adverse effects on historic properties (NRHP-listed, NRHP-eligible, and resources recommended NRHP-eligible). Trekker survey forms for each surveyed resource in the ZVI will be submitted to OPRHP via CRIS Trekker Manager. TRC will also submit an Annotated Properties List in the format of an Excel spreadsheet to CRIS. The list will include the following fields, in accordance with OPRHP Guidelines: property name (if any); address; municipality; county; USN (if any); current NRHP status; current/proposed NRHP criteria/recommended area(s) of significance; integrity; recommended NRHP status; and a primary image.

TRC will provide a spreadsheet and map that identify, per OPRHP Guidelines, all New York State and/or National Register listed properties and districts, and National Historic Landmarks with positive visibility of the Project within a five-mile radius.

Should you have any questions or wish to discuss this methodology, please do not hesitate to contact me at <u>mhyland@trccompanies.com</u>.

Respectfully submitted,

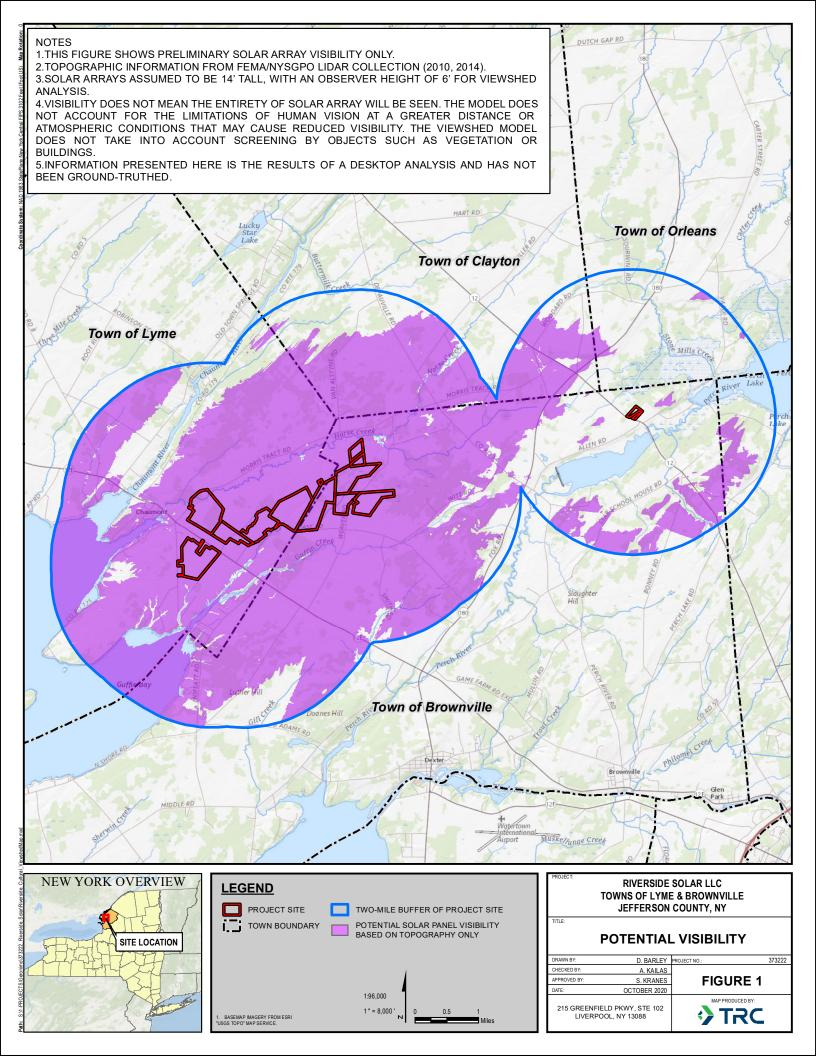
1 Matthew -

Matthew G. Hyland, Ph.D. Senior Architectural Historian

Cc: Rachel Silva, TRC Tim Sara, TRC Brett Hastings, National Grid Renewables

File: 373222.0000.0000







Parks, Recreation, and Historic Preservation

ANDREW M. CUOMO Governor ERIK KULLESEID Commissioner

June 2, 2021

Andrew Davis NYS DPS Three Empire State Plaza Albany, NY 12223

Re: PSC Riverside Solar/ 100 MW/ 1,067 Acres Brownville, Chaumont, and Lyme, Jefferson County, NY 20PR03909

Dear Andrew Davis:

Thank you for requesting the comments of the Division for Historic Preservation of the Office of Parks, Recreation, and Historic Preservation (OPRHP). The Archaeology Unit has reviewed the Phase IB Archaeological Survey report prepared by TRC (Gollup et al. April 2021; 20PR03909) in accordance with the New York State Historic Preservation Act of 1980 (section 14.09 of the New York Parks, Recreation, and Historic Preservation Law). These comments are those of the Division for Historic Preservation and relate only to Archaeological Historic/Cultural resources.

Before we can continue with our review, OPRHP requests the following clarifications and report revisions:

- 1. Management Summary:
  - a. Identify the number and name of archaeological sites and the number of isolated Native American artifact finds only.
  - b. Please indicate the total acreage covered by the pedestrian survey.
- 2. Summary of Phase IA Sensitivity Assessment:
  - a. It appears that the project's Area of Potential Effects (APE) has changed since the Phase IA was conducted. There is a contradiction in the facility acreage considered to have high archaeological sensitivity between the Phase IA & IB (i.e., Table 2-2 283.6 acres versus 399.9 indicated in Field and Laboratory Methods section; Figures 2-1 and 3-1). A discussion of the changes to the project's APE and sensitivity assessment, and how the revised sensitivity assessment was arrived at is warranted.
- 3. Cultural Resources:
  - a. Historic isolated finds (IFs) and "non-site" historic scatters are not considered cultural resources by the OPRHP. Historic IFs and historic field scatters should not be referred to or treated as cultural resources in the report, tables, on maps, or in the recommendations. Please limit discussions of historic scatters as general observations within "Section 4. Field Results."

- b. Please provide a map indicating the approximate location and if possible, the extent of the landowner reported unmarked family cemetery within Survey Area 5 (Figure 4-17) and provide photographs of the potential cemetery location.
- c. <u>TRC-RS-8</u>: Three concrete "features" are reported as potentially representing the remains of a small maple sugar operation. Please provide additional comparative and background information in support of this hypothesis and site designation, including documentation of their presence, and the regularity of maple sugaring in this area.
- d. <u>TRC-RS-9</u>: OPRHP has determined that TRC-RS-9 is not an archaeological site as it is largely comprised of extant structures, very limited cultural material, and a 1940s concrete foundation feature. Archaeological site avoidance is therefore not warranted. Please remove reference to TRC-RS-9 as a site or cultural resource from the report, tables, and figures.
- 4. Methodology:
  - a. Indicate the acreage covered by systematic survey surface in the discussion of each Survey Area where applicable along with the acreage covered by shovel tests.
  - Indicate if reduced-interval testing was conducted around the Native American isolated surface find in Survey Area 2, or around Map Documented Structures (MDSs) (i.e., 1900 MDS, Figure 4-32).
- 5. <u>Maps</u>:
  - a. Please remove those portions of the APE from maps that will no longer be part of the solar Facility (as per Figure 4-1) from overview-type maps (i.e., Figure 1-1 and 3-1).
  - b. Site-specific maps need to have all negative, and positive STPs indicated on them.
  - c. Please overlay site maps on aerial photos, historic maps, or USGS maps instead of white backgrounds and at a wider scope to provide spatial context, and outline the locations of MDSs, historic standing structures, rivers, roads, etc.

We are refraining from determining if TRC-NS-8 is a site until we have the above noted additional information. If TRC-RS-8 is determined by OPRHP to be an archaeological site, a Site Avoidance plan with the site boundary and buffer zone like that provided for TRC-RS-9 (Figure 3) will be requested.

If you have any questions, I can be reached via e-mail at <u>Josalyn.Ferguson@parks.ny.gov</u>.

Sincerely,

Heyn

Josalyn Ferguson, Ph.D. Scientist Archaeology

via email only

c.c. J. Gollup, M. Hyland, M. Mitchell, R. Silva & T. Sara, TRC c.c. Noreena Chaudari DPS c.c. Houtan Moaveni, ORES c.c

c.c. Jesse Bergevin, Oneida Nation

From:	Steinwachs, Erin
To:	jbergevin@oneida-nation.org
Cc:	Joshua Baird; Sara, Tim; Kranes, Samantha; jack.donelan@aes.com; Brett.hastings@aes.com; Michael.farrell@aes.com
Subject:	Request for Consultation: Proposed Riverside Solar Project, Towns of Lyme and Brownville, Jefferson County, New York
Date:	Monday, June 28, 2021 3:57:00 PM
Attachments:	image001.png
	Riverside Solar Phase IA Archaeo Report with Cover 9-18-20.pdf
	Diverside Selar Phase IB Archaeo Penert with Cover 6-21-21 pdf

Dear Mr. Bergevin,

Riverside Solar, LLC (Riverside Solar) proposes to construct the Riverside Solar Project under Section 94-c of the New York Executive Law in the Towns of Lyme and Brownville, Jefferson County, New York (Figure 1 - Project Area). The Project will have a generating capacity of approximately 100 megawatts (MW) and occupy approximately 792.7 acres as shown on Figure 1. TRC Companies (TRC) has been retained by Riverside Solar to provide environmental review and licensing services in support of the Project. The purpose of this letter is to initiate consultation on behalf of Riverside Solar with the Oneida Nation to assist in determining potential impacts to cultural resources that could result from the Project. As requested by the OPRHP, TRC has conducted a Phase I archaeological survey in support of the application and is pleased to submit the Phase IA and IB reports to the Nation. Riverside Solar would also welcome any information you may have on significant archaeological, religious, or cultural sites that may be of special importance to the Nation within the Project area and to continue consultation through the application process. Please do not hesitate to contact me at (240) 556-9181, <u>esteinwachs@trccompanies.com</u> or Tim Sara (301) 276-8040, <u>tsara@trccompanies.com</u>, should you require any additional information.

Thank you,

Erin Steinwachs, MA, RPA Archaeologist/Lab Director



4425-B Forbes Blvd, Lanham, MD 20706 T 240-556-9181 | C 716-345-8062| esteinwachs@trccompanies.com LinkedIn | Twitter | Blog | TRCcompanies.com

Steinwachs, Erin
tony61gonyea@gmail.com; stevethomas808@yahoo.com
Joshua Baird; Sara, Tim; Kranes, Samantha; jack.donelan@aes.com; Brett.hastings@aes.com; Michael.farrell@aes.com
Request for Consultation: Proposed Riverside Solar Project, Towns of Lyme and Brownville, Jefferson County, New York
Monday, June 28, 2021 3:55:00 PM
image001.png
Riverside Solar Phase IA Archaeo Report with Cover 9-18-20.pdf

Dear Mr. Gonyea,

Riverside Solar, LLC (Riverside Solar) proposes to construct the Riverside Solar Project under Section 94-c of the New York Executive Law in the Towns of Lyme and Brownville, Jefferson County, New York (Figure 1 - Project Area). The Project will have a generating capacity of approximately 100 megawatts (MW) and occupy approximately 792.7 acres as shown on Figure 1. TRC Companies (TRC) has been retained by Riverside Solar to provide environmental review and licensing services in support of the Project. The purpose of this letter is to initiate consultation on behalf of Riverside Solar with the Onondaga Nation to assist in determining potential impacts to cultural resources that could result from the Project. As requested by the OPRHP, TRC has conducted a Phase I archaeological survey in support of the application and is pleased to submit the Phase IA and IB reports to the Nation. Riverside Solar would also welcome any information you may have on significant archaeological, religious, or cultural sites that may be of special importance to the Nation within the Project area and to continue consultation through the application process. Please do not hesitate to contact me at (240) 556-9181, <u>esteinwachs@trccompanies.com</u> or Tim Sara (301) 276-8040, <u>tsara@trccompanies.com</u>, should you require any additional information.

Thank you,

Erin Steinwachs, MA, RPA Archaeologist/Lab Director



4425-B Forbes Blvd, Lanham, MD 20706 T 240-556-9181 | C 716-345-8062| esteinwachs@trccompanies.com LinkedIn | Twitter | Blog | TRCcompanies.com



4425-B Forbes Blvd. Lanham, MD 20706 T 301.306.6981 TRCcompanies.com

June 21, 2021

Josalyn Ferguson, Ph.D. Scientist/Archaeology Division for Historic Preservation Office of Parks Recreation and Historic Preservation P.O. Box 189 Waterford, NY 12188-0189

#### RE: Revised Phase IB Report Submittal, ORES Riverside Solar Project/100MW/1,067 Acres Towns of Brownville, Chaumont, and Lyme, Jefferson County, NY 20PR03909

Dear Dr. Ferguson,

Thank you for your review letter of June 2, 2021 offering your agency's comments on the Phase IB Archaeological Survey Report prepared by TRC (Gollup et al. April 2021; 20PR03909) in accordance with the New York State Historic Preservation Act of 1980 (section 14.09 of the New York Parks, Recreation, and Historic Preservation Law, and your request for a revised report addressing your agency's comments. The report was prepared in support of the Office of Renewable Energy Siting's (ORES) 94-c permitting process for the construction and operation of major electrical facilities on behalf of Riverside Solar, LLC.

To facilitate review, the attached table provides TRC's response to each comment indicating how they were addressed in the revised report. As requested, comment addressed are: 1) Management Summary (1a and b); 2) Summary of Phase IA Sensitivity Assessment (2a); 3) Cultural Resources (3a - d); 4) Methodology (4a and b), and 5) Maps (5a - c).

Please do not hesitate to contact me at (301) 276-8040, or <u>tsara@trccompanies.com</u> should you have any questions regarding this submittal. We look forward to continued consultation with your agency as we move forward with this project.

Sincerely yours,

- An/Ana

Timothy R. Sara, RPA Program Manager, Archaeology

c.c. S. Kranes, TRC N. Chaudari DPS H. Moaveni, ORES

via CRIS upload only

TRC File: 373222.2000.0000

	OPRHP Comment	Response
1a Management Summary	Identify the number and name of archaeological sites and the number of isolated Native American artifact finds only.	As per OPRHP instructions below (Historic isolated finds (IFs) and "non- site" diffuse historic scatters are not considered cultural resources by the OPRHP"), archaeological resources have been limited to sites that either have features or can be associated to an MDS.
1b Management Summary	Please indicate the total acreage covered by the pedestrian survey.	Added number of acres of systematic surface survey to the management summary.
2a Summary of Phase IA Sensitivity	It appears that the project's Area of Potential Effects (APE) has changed since the Phase IA was conducted. There is a contradiction in the facility acreage	Table 2-2 and Figure 2-1 depict the Phase IA high sensitivity acreage, 283.6 total acres.
Assessment	considered to have high archaeological sensitivity between the Phase IA & IB (i.e., Table 2-2 283.6 acres versus 399.9 indicated in Field and Laboratory Methods section; Figures 2-1 and 3-1). A discussion of the changes to the project's APE and sensitivity assessment and how the sensitivity assessment was arrived at is warranted.	The OPRHP <i>New Guidelines</i> define areas of high archaeological sensitivity as: (1) within 100-meters (328 feet) of permanent water (rivers, streams, wetlands, ponds and lakes and hydric soils) and on slopes equal to or less than 12 percent; (2) within known archaeological sites; and (3) locations of standing or demolished historic structures. Prior to Phase IB survey, the archaeological sensitivity of the Project Area was revised utilizing the updated OPRHP sensitivity guidelines. (pg 8 – Field and Laboratory Methods). Figures 3-1 reflects the <i>New Guidelines</i> and show the recalculated high sensitivity acreage, 399.9 total acres.
3a Cultural	Historic isolated finds (IFs) and "non-site" historic	All historic isolated finds and historic scatters have been cut down to mention
Resources	scatters are not considered cultural resources by the OPRHP. Historic IFs and historic field scatters should not be referred to or treated as cultural resources in the report, tables, on maps, lease limit discussions of historic scatters as general observations within Section 4. Field Results.	on maps (as Positive STP (Historic) and a brief mention in the Results Chapter. All previously assigned Field numbers have been removed.
3b Cultural Resources	Please provide a map indicating the approximate location and if possible, the unmarked family cemetery within Survey Area 5 (Figure 4-17) and provide photographs of the potential cemetery location.	The landowner was vague about the possibility and location of a cemetery; no headstones were observed in the field and thus no map location or photos can be provided.
3c Cultural Resources	TRC-RS-8: Three concrete "features" are reported as potentially representing the remains of a small maple sugar operation. Please provide additional comparative	Additional comparative and background information including documentation of their presence, and regularity of maple sugaring in this area has been added to Section 5: Newly Recorded Resources (pg. 50-51).

# Riverside Solar Project - Revised Phase IB Report - Review Comment/Response Table

# **> TRC**

	OPRHP Comment	Response
	and background information in support of this hypothesis and site designation, including documentation of their presence, and the regularity of maple sugaring in this area.	
3d Cultural Resources	TRC-RS-9: OPRHP has determined that TRC-RS-9 is not an archaeological site as it is largely comprised of extant structures, very limited cultural material, and a 1940s concrete foundation feature. Archaeological site avoidance is therefore not warranted. Please remove reference to TRC-RS-9 as a site or cultural resource from the report, tables, and figures.	References to TRC-RS-9 as a cultural resource is removed from the report, tables, and figures.
4a Methodology	Indicate the acreage covered by systematic survey surface in the discussion of Survey Area where applicable along with the acreage covered by shovel tests.	Systematic surface survey acreage totals were added to the Survey Area discussion sections.
4b Methodology	Indicate if reduced-interval testing was conducted around the Native American isolated surface find in Survey Area 2, or around Map Documented Structures (MDSs) (i.e., 1900 MDS, Figure 4-32).	Reduced interval testing was conducted around the Native American isolated surface find and this was indicated in Survey Area 2. Reduced interval testing was not conducted around MDSs.
3c Methodology	Pg. 10 – 100% sample of high sensitivity areas was surveyed, not 100% of Area of Potential Effects (APE) was surveyed. Please correct.	Corrected and removed APE.
5a Maps	Please remove those portions of the APE from maps that will no longer be part of the Solar Facility (as per Figure 4-1) from overview-type maps (i.e., Figure 1-1 and 3-1).	Removed portions of the APE from maps that will no longer be a part of the Solar Facility from overview-type maps.
5b Maps	Site -specific maps need to have all negative, and positive STPs indicated on them.	All negative and positive STPs are on site-specific maps and indicated in the legend.
5c Maps	Please overlay site maps on aerial photos, historic maps, or USGS maps instead of white backgrounds and at a wider scope to provide spatial context, and outline the locations of MDSs, historic standing structures, rivers, roads, etc.	Site maps were overlayed onto contextual maps instead of a white background and zoomed out to a wider scope to provide spatial context. Figures with site measurements in plan map form were renamed and a small inset map with contextual information was added in.

From: Jesse Bergevin <jbergevin@oneida-nation.org>
Sent: Tuesday, July 27, 2021 11:03 AM
To: Steinwachs, Erin <ESteinwachs@trccompanies.com>
Cc: Joshua Baird <joshua.baird@aes.com>; Sara, Tim <TSara@trccompanies.com>; Kranes, Samantha
<SKranes@trccompanies.com>; Jack Donelan <jack.donelan@aes.com>; Brett Hastings <Brett.hastings@aes.com>;
Michael Farrell <Michael.farrell@aes.com>
Subject: [EXTERNAL] RE: Request for Consultation: Proposed Riverside Solar Project, Towns of Lyme and Brownville, Jefferson County, New York

# This is an **EXTERNAL** email. Do not click links or open attachments unless you validate the sender and know the content is safe.

VIA E-MAIL ESteinwachs@trccompanies.com

Ms. Erin Steinwachs TRC Companies

Dear Ms. Steinwachs,,

On June 28, 2021, the Oneida Indian Nation (the "Nation") received an email and documentation from TRC Companies (TRC) regarding the Riverside Solar Project (the "Project") in the Towns of Lyme and Brownville, Jefferson County. The Nation has reviewed the attached *Phase IA Archaeological Study and Sensitivity Assessment, Riverside Solar Project, Jefferson County, New York* and *Phase IB Archaeological Survey, Riverside Solar Project, Jefferson County, New York*. The Nation has no comments on the reports and no additional comments to offer regarding the Project's area of potential effect (APE) at this time. The Nation requests that TRC or Riverside Solar, LLC. reach out to the Nation if there are any changes to the Project's APE in the future.

If you have any questions, please call me at (315) 829-8463.

Best Regards,

JESSE BERGEVIN Historical Resources Specialist

#### **ONEIDA INDIAN NATION**

P: 315.829.8463 2037 Dream Catcher Plaza



From: Steinwachs, Erin [mailto:ESteinwachs@trccompanies.com]
Sent: Monday, June 28, 2021 3:59 PM
To: Jesse Bergevin
Cc: Joshua Baird; Sara, Tim; Kranes, Samantha; Jack Donelan; Brett Hastings; Michael Farrell
Subject: Request for Consultation: Proposed Riverside Solar Project, Towns of Lyme and Brownville, Jefferson County, New York

Dear Mr. Bergevin,

Riverside Solar, LLC (Riverside Solar) proposes to construct the Riverside Solar Project under Section 94-c of the New York Executive Law in the Towns of Lyme and Brownville, Jefferson County, New York (Figure 1 - Project Area). The Project will have a generating capacity of approximately 100 megawatts (MW) and occupy approximately 792.7 acres as shown on Figure 1. TRC Companies (TRC) has been retained by Riverside Solar to provide environmental review and licensing services in support of the Project. The purpose of this letter is to initiate consultation on behalf of Riverside Solar with the Oneida Nation to assist in determining potential impacts to cultural resources that could result from the Project. As requested by the OPRHP, TRC has conducted a Phase I archaeological survey in support of the application and is pleased to submit the Phase IA and IB reports to the Nation. Riverside Solar would also welcome any information you may have on significant archaeological, religious, or cultural sites that may be of special importance to the Nation within the Project area and to continue consultation through the application process. Please do not hesitate to contact me at (240) 556-9181, <u>esteinwachs@trccompanies.com</u> or Tim Sara (301) 276-8040, <u>tsara@trccompanies.com</u>, should you require any additional information.

Thank you,

Erin Steinwachs, MA, RPA Archaeologist/Lab Director



4425-B Forbes Blvd, Lanham, MD 20706 T 240-556-9181 | C 716-345-8062| <u>esteinwachs@trccompanies.com</u> LinkedIn | Twitter | Blog | TRCcompanies.com



# Parks, Recreation, and Historic Preservation

ANDREW M. CUOMO Governor ERIK KULLESEID Commissioner

July 23, 2021

Tim Sara. Program Manager, Cultural Resources TRC 4425-B Forbes Blvd. Lanham, MD 20706

Re: USACE Riverside Solar Project (100 MW/~792.7 Acres) Brownville, Chaumont, and Lyme, Jefferson County, NY 20PR03909

Dear Tim Sara:

The Division for Historic Preservation of the Office of Parks, Recreation and Historic Preservation (OPRHP) has reviewed the revised Phase IB Cultural Resources Investigation report prepared by TRC (Gollup et al, revised June 2021; 21SR00285) in accordance with the New York State Historic Preservation Act of 1980 (Section 14.09 of the New York Parks, Recreation and Historic Preservation Law). These comments are those of the Division for Historic Preservation and relate only to archaeological Historic/Cultural resources.

Based upon our review, OPRHP/SHPO is requesting the following:

- 1. <u>Management Summary:</u> The requested addition of the total acreage covered by the Pedestrian Survey, the removal of "non-site historic field scatters," historic isolated finds, and Site TRC-RS-9 were not made. Please rectify.
- 2. Sections 3, 4, 6 & Artifact Tables: Cultural Resources:
  - a. The requested removal of reference to historic isolated finds and their associated field numbers were not made across the entirety of the document, including artifact tables. Please rectify.
  - b. "Non-site historic field scatters" may be referenced in Section 4, but the field numbers should be removed. Please remove Artifact tables referencing such scatters.
  - c. References to TRC-RS-9 were not removed entirely from the report and artifact tables. Please rectify.
- 3. Section 5: Isolated Finds: Remove discussion of historic isolated find TRC-IF-6.
- 4. <u>Potential Family Cemetery:</u> The potential presence of a highly sensitive cultural resource within the proposed facility's Area of Potential Effects (APE) is problematic. Cemeteries are to be avoided. Due to concerns for potential facility impacts to unmarked graves and human remains, OPRHP is requesting additional research be conducted that may lead to clarification of the cemetery's presence. Please include the following:

...2

- a. <u>Map</u>: A map outlining the perceived location of the cemetery as indicated by the landowner (vague or otherwise) and where TRC searched for corroborating headstones.
- b. <u>Expanded literature review, map consultation, and informant interviews</u>. Please consult such relevant documents as historic deed, census, and death records, county atlas' and histories, etc. Consultation with the local town and/or county historian. And discussions/interviews with the landowner, neighbors, etc. are also likely warranted.
- c. <u>Discussion</u>: Present a discussion of the additional research and findings regarding the cemetery, as well as TRC's arguments and conclusions regarding the presence of the cemetery, and whether avoidance of the perceived cemetery location is warranted.

OPRHP reached out to the involved Indigenous Nations regarding the project and provided them with copies of the Phase IB Survey Report. Neither the Oneida Nation nor the Onondaga Nation provided OPRHP with their comments.

Please submit the revised report using the Cultural Resource Information System (CRIS) Survey token provided with this correspondence.

If you have any questions, I can be reached via e-mail at <u>Josalyn.Ferguson@parks.ny.gov</u>.

Sincerely,

tyurn

Josalyn Ferguson, Ph.D. Scientist Archaeology

via email only

c.c. Andrew Davis, Jasmine Matley & Noreena Chaudari, DPS c.c. Houtan Moaveni, ORES c.c. Jesse Bergevin, Oneida Nation c.c. Lindsey Doktor, USACE c.c. Matthew Hyland, Michael Mitchell & Rachel Silva, TRC



4425-B Forbes Blvd. Lanham, MD 20706 T 301.306.6981 TRCcompanies.com

July 28, 2021

Josalyn Ferguson, Ph.D. Scientist/Archaeology Division for Historic Preservation Office of Parks Recreation and Historic Preservation P.O. Box 189 Waterford, NY 12188-0189

#### RE: Revised Phase IB Report Submittal, ORES Riverside Solar Project/100MW/1,067 Acres Towns of Brownville, Chaumont, and Lyme, Jefferson County, NY 20PR03909

Dear Dr. Ferguson,

Thank you for your review letter of July 23, 2021, offering your agency's comments on the Phase IB Archaeological Survey Report prepared by TRC (Gollup et al. revised June 2021; 20PR03909) in accordance with the New York State Historic Preservation Act of 1980 (section 14.09 of the New York Parks, Recreation, and Historic Preservation Law, and your request for a revised report addressing your agency's comments. The report was prepared in support of the Office of Renewable Energy Siting's (ORES) 94-c permitting process for the construction and operation of major electrical facilities on behalf of Riverside Solar, LLC.

To facilitate review, the attached table provides TRC's response to each comment indicating how they were addressed in the revised report. As requested, comment addressed are: 1) Management Summary; 3, 5, 6) a-c; 5) Isolated Finds (5a); Potential Family Cemetery.

Please do not hesitate to contact me at (301) 276-8040, or <u>tsara@trccompanies.com</u> should you have any questions regarding this submittal. We look forward to continued consultation with your agency as we move forward with this project.

Sincerely yours,

= An/Ant

Timothy R. Sara, RPA Program Manager, Archaeology

c.c. S. Kranes, TRC N. Chaudari DPS H. Moaveni, ORES

via CRIS upload only

TRC File: 373222.2000.0000

# **Riverside Solar Project - Revised Phase IB Report - Review Comment/Response Table**

	OPRHP Comment	Response
1. Management Summary	The requested addition of the total acreage covered by the Pedestrian Survey, the removal of "non-site historic field scatters," historic isolated finds, and Site TRC-RS- 9 were not made. Please rectify.	<ul> <li>This information was included in the previous round of edits, see below for current instances in report.</li> <li>"In total, 6,751 shovel test pits (STPs) were excavated, and 13.88 acres of systematic surface survey was completed" (iii).</li> <li>"In total, 13.88 acres of systematic surface survey was completed." (8).</li> <li>In total, 6,751 STPs were excavated, and 13.88 acres of systematic surface survey were completed, resulting in the recovery of 170 artifacts (12).</li> <li>"In total, 6,751 STPs were excavated, and 13.88 acres of systematic surface survey was completed" (59).</li> <li>All instances of "Non-site historic field scatters" were removed except in Section 4.</li> <li>All artifacts from TRC-RS-9 were removed from the artifact tables.</li> </ul>
2a. Sections 3, 4, 6 & Artifact Tables: Cultural Resources	The requested removal of reference to historic isolated finds and their associated field numbers were not made across the entirety of the document, including artifact tables. Please rectify.	All instances of "historic isolated finds" were removed except in Section 4. All field numbers except for TRC-RS-8 and TRC-IF-3 have been removed. All artifact tables have been corrected to exclude artifacts found outside of TRC-RS-8 and TRC-IF-3.
2b. Sections 3, 4, 6 & Artifact Tables: Cultural Resources	"Non-site historic field scatters" may be referenced in Section 4, but the field numbers should be removed. Please remove Artifact tables referencing such scatters.	<ul> <li>All instances of "Non-site historic field scatters" were removed except in Section 4.</li> <li>All field numbers except for TRC-RS-8 and TRC-IF-3 have been removed.</li> <li>All artifact tables have been corrected to exclude artifacts found outside of TRC-RS-8 and TRC-IF-3.</li> </ul>

# **>TRC**

OPRHP Comment		Response
2c. Sections 3,	References to TRC-RS-9 were not removed entirely	Any mention of TRC-RS-9 was removed from the report.
4, 6 & Artifact	from the report and artifact tables. Please rectify.	
Tables: Cultural		All artifacts from TRC-RS-9 were removed from the artifact tables.
Resources		
3. Isolated Finds	Remove discussion of historic isolated find TRC-IF-6.	Any mention of TRC-IF-6 was removed from the report.
		All artifacts from TRC-IF-6 were removed from the artifact tables.
4. Potential	The potential presence of a highly sensitive cultural	Added an "Additional Potential Cemetery Research" section including a
Family	resource within the proposed facility's Area of Potential	discussion of the additional research and findings regarding a potential
Cemetery	Effects (APE) is problematic. Cemeteries are to be	cemetery, TRC's arguments and conclusions regarding the presence of a
	avoided. Due to concerns for potential facility impacts	potential cemetery:
	to unmarked graves and human remains, OPRHP is	
	requesting additional research be conducted that may	• A map outlining the perceived location of the cemetery and where
	lead to clarification of the cemetery's presence.	TRC searched for corroborating headstones.
	Please include the following:	Informant interview including the current landowner, former Town
		of Lyme Historian, and current Town of Lyme historian; map
	a. Map: A map outlining the perceived location of the	consultation; and an expanded literature review.
	cemetery as indicated by the landowner (vague or	
	otherwise) and where TRC searched for corroborating	Added a "Site Avoidance Plan" section providing avoidance of TRC-RS-8.
	headstones.	
	b. Expanded literature review, map consultation, and	
	informant interviews. Please consult such relevant	
	documents as historic deed, census, and death records,	
	county atlas' and histories, etc. Consultation with the	
	local town and/or county historian. And	
	discussions/interviews with the landowner, neighbors,	
	etc. are also likely warranted.	
	c. Discussion: Present a discussion of the additional	
	research and findings regarding the cemetery, as well as	
	TRC's arguments and conclusions regarding the	
	presence of the cemetery, and whether avoidance of the	
	perceived cemetery location is warranted.	



# Parks, Recreation, and Historic Preservation

ANDREW M. CUOMO Governor ERIK KULLESEID Commissioner

August 9, 2021

Tim Sara, Program Manager, Cultural Resources TRC 4425-B Forbes Blvd Lanham, MD 20706

Re: USACE Riverside Solar Project (100 MW/~792.7 Acres) Brownville, Chaumont, and Lyme, Jefferson County, NY 20PR03909

Dear Tim Sara:

Thank you for requesting the comments of the New York State Historic Preservation Office (SHPO). We have reviewed the revised Phase IB Archaeological Survey report prepared by TRC (Gollup et al. July 28, 2021; 21SR00285) in accordance with Section 106 of the National Historic Preservation Act of 1966. These comments are those of the SHPO and relate only to Archaeological Historic/Cultural resources.

The SHPO acknowledges that one (1) Historic Site (TRC-RS-8, USN 04513.000202) was identified during the above noted investigation. The eligibility of TRC-RS-8 for the State or National Registers of Historic Places remains undetermined, and thus the site (including a fifty-foot (50-ft) buffer as per the enclosed figure) is to be avoided during construction and the Site Avoidance and Protection Measures noted in the report are to be implemented (see Page 60). If there are inadvertent impacts to Historic Site TRC-RS-8 during construction, the impacts are to be reported to the SHPO immediately.

Additional research conducted by TRC subsequent to the initial reporting of a possible family cemetery within the proposed project's Area of Potential Effects (APE) concluded that there was no corroborating evidence in support of the cemetery's existence. It is the SHPO's understanding that the perceived location of the possible cemetery will be avoided as the area is within a drainage that will not be impacted by construction (see report Figure 5-12, attached herein). If an inadvertent discovery of possible human remains occurs during construction, the SHPO/OPRHP's Human Remains Discovery Protocol (January 2021, Appendix C of report) is to be followed, construction in the area is to cease, the human remains/possible human remains are to be left in the ground and reported to the SHPO immediately.

With the condition that the above-noted Site Avoidance and Protection Measures for historic site TRC-RS-8 are implemented and the SHPO/OPRHP's Human Remains Discovery Protocols are followed as applicable, the Archaeology Unit has no further archaeological concerns for this project. Should the project design change, the SHPO recommends further consultation with this office.

Tim Sara August 9, 2021 <u>Page 2.</u>

Please note, before a determination can be rendered by this office, our Survey & Evaluation Unit must complete their review of this undertaken. Please continue to consult with Dan Bagrow regarding potential affects to above-ground structural/cultural resources.

If you have any questions, I can be reached via e-mail at <u>Josalyn.Ferguson@parks.ny.gov</u>.

Sincerely,

yum

Josalyn Ferguson, Ph.D. Scientist Archaeology

via email only

Encl./Attch.

c.c. Andrew Davis, Jasmine Matley & Noreena Chaudari, DPS

c.c. Houtan Moaveni, ORES

c.c. Jesse Bergevin, Oneida Nation

c.c. Lindsey Doktor, USACE

c.c. Matthew, Hyland, Michael Mitchell & Rachel Silva, TRC

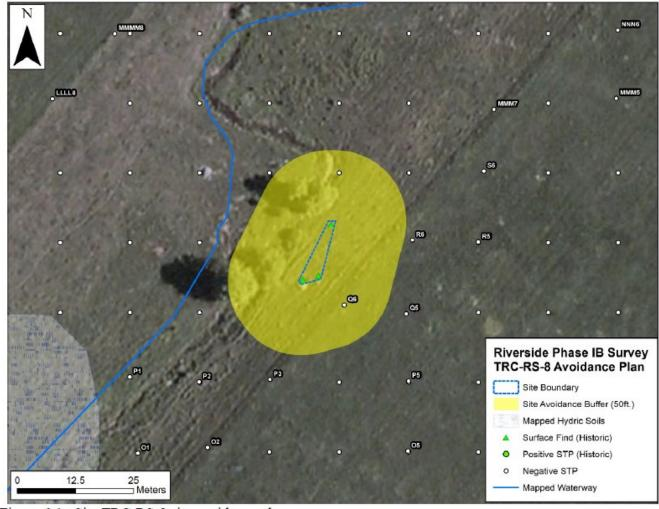


Figure 6-1. Site TRC-RS-8 site avoidance plan.

*Lyme, Three Mile Bay, Wilcoxville* in *Jefferson County 1964, NY;* and the *United States Geological Survey* (USGS) 7.5-Minute Topographic Brownville Quadrangle from 1943, 1958, and 2019.

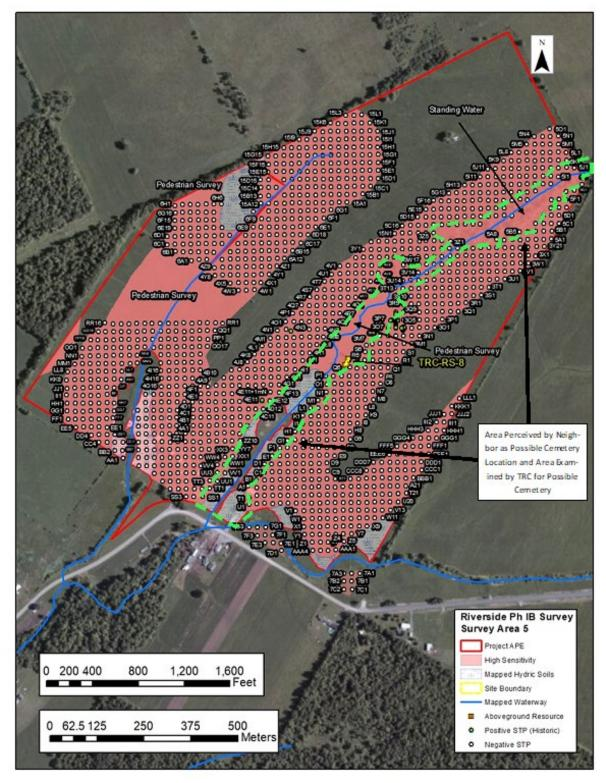
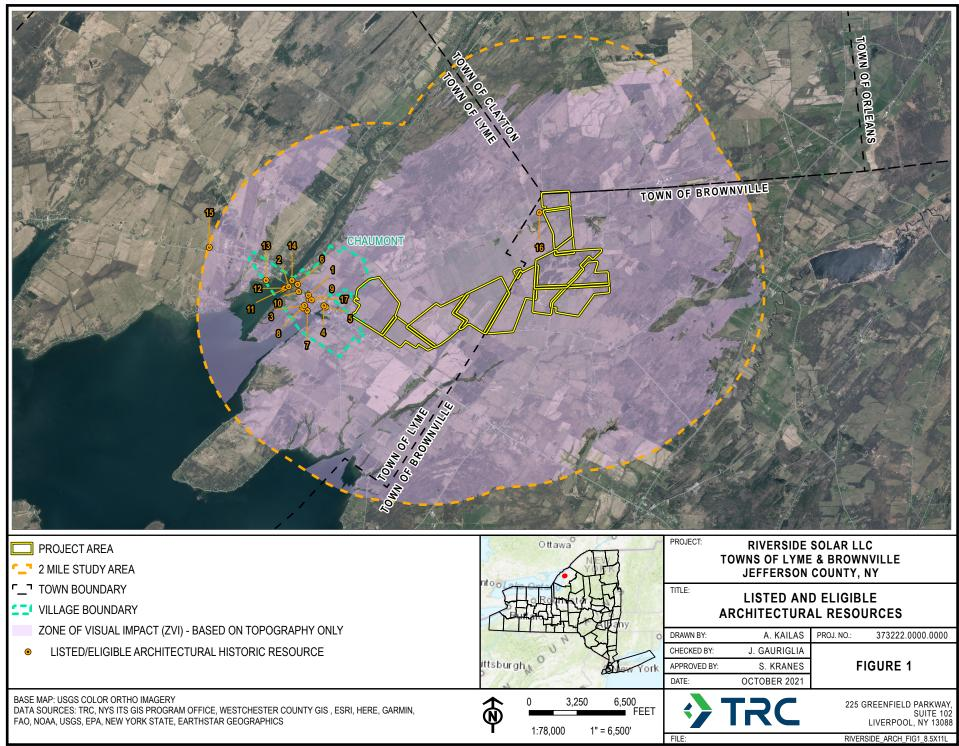
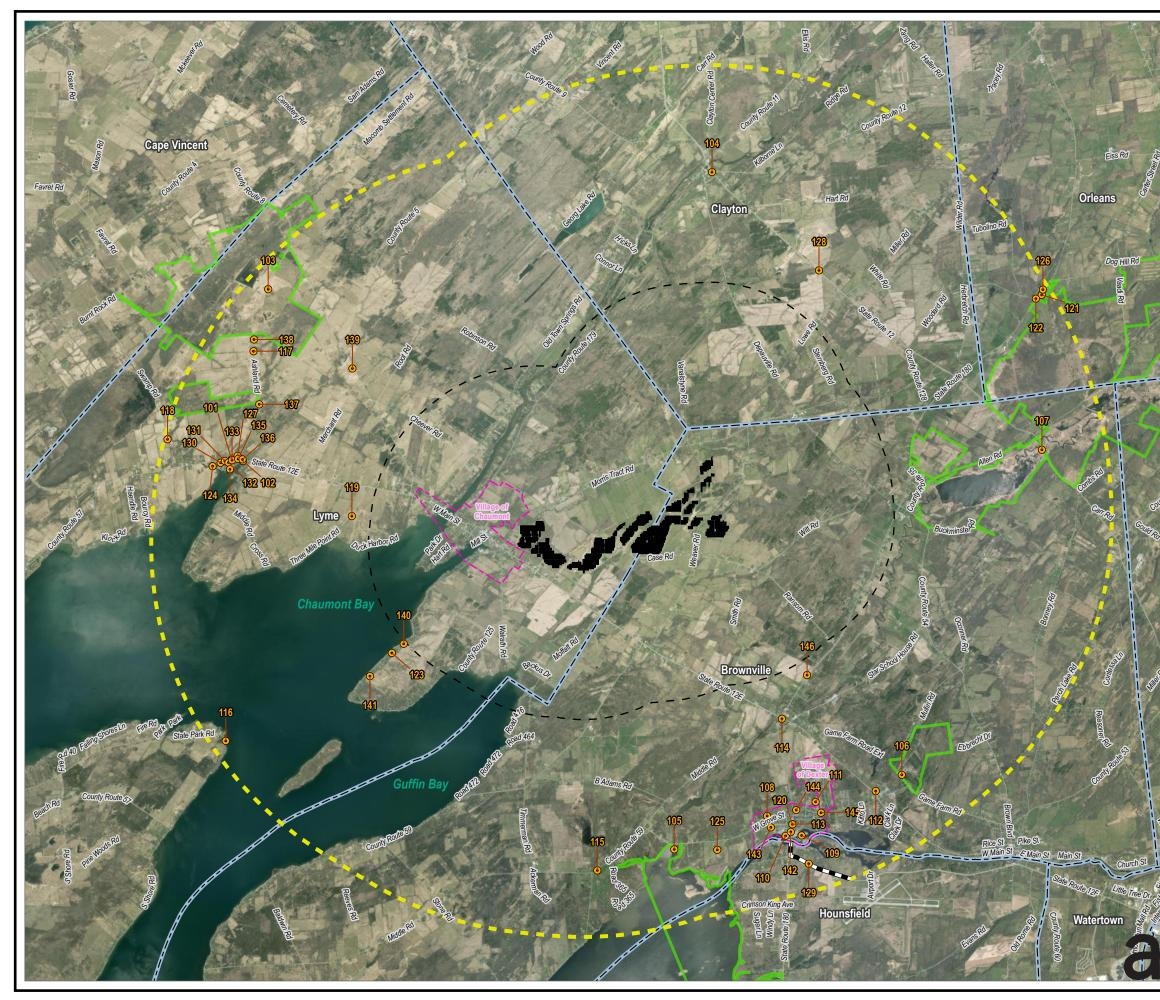


Figure 5-12. Area perceived by neighbor as possible cemetery location and area examined by TRC for possible cemetery.





#### LEGEND



AESTHETIC RESOURCES

BLACK RIVER TRAIL SCENIC BYWAY

- NYSDEC WMA LANDS
- PROPOSED PV ARRAY
- TWO MILE STUDY AREA
  - FIVE MILE STUDY AREA
- VILLAGE BOUNDARY
- TOWN BOUNDARY

NOTES: 1. THIS FIGURE IS DESIGNED TO BE VIEWED OR PRINTED IN COLOR AT 11X17.

BASE MAP: ESRI "WORLD STREET MAP" 2021 ONLINE SERVICE LAYER. DATA SOURCES: AES, TRC, NYSGIS, NYSDEC, 2021.



1:84,000 1" = 7,000' 0 3. ntoo Lake Octave

0 3,500 7,000 PROJECT: BIVERSID



# RIVERSIDE SOLAR LLC TOWNS OF LYME & BROWNVILLE JEFFERSON COUNTY, NY

AESTHETIC RESOURCE OVERVIEW BETWEEN 2 & 5 MILES

DRAWN BY:	A. KAILAS	PROJ. NO.: 373222
CHECKED BY:	J. GUARIGLIA	
APPROVED BY:	S. KRANES	FIGURE 2
DATE:	SEPTEMBER 2021	
<ul> <li>•</li> <li>•</li> </ul>	TRC	215 GREENFIELD PKWY, STE 102 LIVERPOOL, NY 13088

Pamelia

LaneR