



PHOTO SIMULATION

Representative Viewpoint 01 Maalahi Street

Revised Layout (dated August 2020)



VICINITY MAP

Photograph Information

Time of photograph: 02/15/2020
Date of photograph: 4:45 p.m.
Weather condition: Partly Cloudy
Viewing direction: Southeast
Latitude: 20.863192°
Longitude: -156.517477°
Photo Location: The photo was taken along Maalahi Street approximately 2.4 miles northwest of the Project.







PHOTO SIMULATION

Representative Viewpoint 02Waikapu

Revised Layout (dated August 2020)



VICINITY MAP

Photograph Information

Time of photograph: 02/16/2020
Date of photograph: 3:00 p.m.
Weather condition: Partly Cloudy
Viewing direction: Southeast
Latitude: 20.857460°
Longitude: -156.500999°
Photo Location: The photo was taken from the Waikapu neighborhood approximately 1.25 miles northwest of the Project.







PHOTO SIMULATION

Representative
Viewpoint 03
Kuiheilani Highway
Northern View

Revised Layout (dated August 2020)



VICINITY MAP

Photograph Information

Time of photograph: 3:45 p.m.
Date of photograph: 02/16/2020
Weather condition: Partly Cloudy
Viewing direction: Southeast
Latitude: 20.854365°
Longitude: -156.481891°
Photo Location: The photo was
taken along Kuiheilani Highway
approximately 350 feet northeast of
the Project.







PHOTO SIMULATION

Representative
Viewpoint 04
Kuiheilani Highway
Central View

Revised Layout (dated August 2020)



VICINITY MAP

Photograph Information

Time of photograph: 5:00 p.m.
Date of photograph: 02/16/2020
Weather condition: Partly Cloudy
Viewing direction: Northeast
Latitude: 20.843697°
Longitude: -156.487480°
Photo Location: The photo was
taken along Kuiheilani Highway
approximately 1800 feet east of the
Project.






PHOTO SIMULATION

Representative Viewpoint 05 Haleakala Highway



VICINITY MAP

Photograph Information

Time of photograph: 02/16/2020
Date of photograph: 10:00 a.m.
Weather condition: Partly Cloudy
Viewing direction: West
Latitude: 20.859692°
Longitude: -156.368011°
Photo Location: The photo was
taken along Haleakala Highway
approximately 7 miles northeast of
the Project.

Simulation is based on preliminary design dated 4/2/2020, excluding Area 1 of the solar array.








PHOTO SIMULATION

Representative
Viewpoint 06
Waiohuli
Community Center



VICINITY MAP


Photograph Information

Time of photograph: 02/16/2020
Date of photograph: 12:10 p.m.
Weather condition: Partly Cloudy
Viewing direction: Northwest
Latitude: 20.732310°
Longitude: -156.360212°
Photo Location: The photo was taken from the Waiohuli Community Center approximately 11 miles southeast of the Project.

Simulation is based on preliminary design dated 4/2/2020, excluding Area 1 of the solar array.







Simulated Conditions A second conditions A second

Kuiheilani Solar Project

PHOTO SIMULATION

Representative Viewpoint 07 Maui Veterans Highway (at Nāki'i Road)

Revised Layout (dated August 2020)




VICINITY MAP

Photograph Information

Time of photograph: 08/06/2020
Date of photograph: 6:50 a.m.
Weather condition: Partly Cloudy
Viewing direction: West
Latitude: 20.845583°
Longitude: -156.462861°
Photo Location: The photo was
taken from along the Maui Veterans
Highway approximately 1 mile east of
the Project.





Simulated Conditions If the second conditions is a second condition of the se

Kuiheilani Solar Project

PHOTO SIMULATION

Representative Viewpoint 08Maui Veterans Highway
(at Mehameha Loop)

Revised Layout (dated August 2020)




VICINITY MAP

Photograph Information

Time of photograph: 08/06/2020
Date of photograph: 7:00 a.m.
Weather condition: Partly Cloudy
Viewing direction: West
Latitude: 20.833444°
Longitude: -156.466056°
Photo Location: The photo was
taken from along the Maui Veterans
Highway approximately 1 mile east of
the Project.





Simulated Conditions The Project Area, indicated by the red overlay is obscured by existing terrain and vegetation

Kuiheilani Solar Project

PHOTO SIMULATION

Representative
Viewpoint 09
Central Maui Regional
Sports Complex

Preliminary Layout (dated April 2020)



VICINITY MAP

Photograph Information

Time of photograph: 08/06/2020
Date of photograph: 7:30 a.m.
Weather condition: Clear
Viewing direction: South
Latitude: 20.858833°
Longitude: -156.481944°
Photo Location: The photo was taken from the Central Maui Regional
Sports Complex approximately 1800 feet north of the Project.





Simulated Conditions Simulated Conditions

Kuiheilani Solar Project

PHOTO SIMULATION

Representative Viewpoint 10 Kuihelani Highway (near Waikapū Stream)

Revised Layout (dated August 2020)



VICINITY MAP

Photograph Information

Time of photograph: 08/06/2020
Date of photograph: 7:55 a.m.
Weather condition: Sunny
Viewing direction: East
Latitude: 20.837283°
Longitude: -156.491014°
Photo Location: The photo was taken from along Kuiheilani Highway approximately 800 Feet west of the Project.







PHOTO SIMULATION

Representative Viewpoint 11 Wai'ale Road (Waikapū)

Revised Layout (dated August 2020)



VICINITY MAP

Photograph Information

Time of photograph: 08/06/2020
Date of photograph: 8:15 a.m.
Weather condition: Sunny
Viewing direction: Southeast
Latitude: 20.855425°
Longitude:-156.498489°
Photo Location: The photo was
taken from along Wai'ale Road
approximately 1.2 miles northwest of
the Project.







PHOTO SIMULATION

Representative Viewpoint 12 Mo'ohele Road (Wailuku)

Revised Layout (dated August 2020)




VICINITY MAP

Photograph Information

Time of photograph: 08/06/2020
Date of photograph: 7:20 a.m.
Weather condition: Sunny/Hazy
Viewing direction: Southeast
Latitude: 20.858050°
Longitude: -156.503550°
Photo Location: The photo was
taken from along Mo'ohele Road
approximately 1.5 miles northwest of
the Project.








PHOTO SIMULATION

Representative Viewpoint 13 Ku'ikahi Drive (Wailuku Heights)

Revised Layout (dated August 2020)



VICINITY MAP

Photograph Information

Time of photograph: 08/06/2020
Date of photograph: 7:40 a.m.
Weather condition: Sunny
Viewing direction: Southeast
Latitude: 20.868500°
Longitude: -156.508444°
Photo Location: The photo was taken from the Wailuku Heights neighborhood approximately 2 miles northwest of the Project.








PHOTO SIMULATION

Representative Viewpoint 14 South Alu Road (Wailuku Heights)

Revised Layout (dated August 2020)



VICINITY MAP

Photograph Information

Time of photograph: 08/06/2020
Date of photograph: 7:40 a.m.
Weather condition: Sunny
Viewing direction: Southeast
Latitude: 20.868722°
Longitude: -156.514055°
Photo Location: The photo was taken from the Wailuku Heights neighborhood approximately 2.5 miles northwest of the Project.

